M.D. OF CARDSTON

ENVIRONMENTALLY SIGNIFICANT AREAS IN THE OLDMAN RIVER REGION

Π


1 1


Π

1


Π

Π





VOLUME I NATURAL FEATURES



ENVIRONMENTALLY SIGNIFICANT AREAS IN THE OLDMAN RIVER REGION

MUNICIPAL DISTRICT OF CARDSTON

February 1987

Prepared by:

COTTONWOOD CONSULTANTS LTD. Calgary, Alberta

For:

RESOURCE EVALUATION AND PLANNING ALBERTA FORESTRY LANDS AND WILDLIFE

and

OLDMAN RIVER REGIONAL PLANNING COMMISSION Lethbridge, Alberta


TABLE OF CONTENTS VOLUME I

1.0	INT	INTRODUCTION 1					
2.0	DAT	DATA COLLECTION METHODS					
	2.1	Aerial I	Photograph Interpretation	5			
	2.2	Literatu	ure Review	6			
	2.3	Intervie	ews	6			
	2.4	Field S	Surveys	6			
3.0	OVE	RVIEW	OF NATURAL FEATURES	7			
	3.1	The Ph	nysical Setting	7			
		3.1.1 3.1.2 3.1.3	Porcupine Hills Rocky Mountain Foothills Great Plains	7 7 8			
	3.2	The Liv	ving Component	8			
		3.2.1 3.2.2 3.2.3	Grassland Habitats Parkland Habitats Rocky Mountain Habitats	9 10 10			
4.0	EVA	LUATIO	ON OF ENVIRONMENTALLY SIGNIFICANT AREAS	13			
	4.1		a for Environmentally Significant Areas	13			
	4.2	Level c	of Significance	14			
	4.3	Areas	with Major Physical Constraints	16			
5.0	MAN	NAGEMI	ENT OF ENVIRONMENTALLY SIGNIFICANT AREAS	17			
	5.1	Guiding	g Principles	17			
	5.2			18			
	5.3	Specifi	c Management Considerations	19			
		5.3.1 5.3.2 5.3.3 5.3.4 5.3.5 5.3.6	Significant Natural Landscapes Significant Wildlife Habitats Key Fish Habitats Other Considerations for Areas of Biological Importance Significant Geological Sites Areas with Major Physical Constraints	19 19 21 22 23 23			
6.0	DAT	A GAP	S	25			
7.0	FUT	URE RI	ESEARCH	27			
8.0	REF	REFERENCES					
9.0	ENV	IRONM	ENTALLY SIGNIFICANT AREA CHECKSHEETS	35			

279-211-0 - 10 - 11¹2-2

en de la companya de la

1.0 INTRODUCTION



1.0 INTRODUCTION

Environmentally Significant Natural Areas (ESA's) are important, useful and often sensitive features of the landscape. They provide long-term benefits to our society by maintaining essential ecological processes and by providing useful products. Large portions of many of Alberta's natural landscapes have been converted to other uses. Surface mining, forestry, agricultural, industrial and urban developments will continue to put pressure on the remaining natural areas. The identification and management of important natural areas is a valuable addition to the traditional socio-economic factors which have largely determined land use planning in the past. The social and economic benefits which ESA's and other natural areas provide are major and are just beginning to be recognized (Butler 1983; Power 1985; Wallis 1983 and 1985).

A few of the functions and uses of natural ESA's are defined by Eagles (1984):

- 1. Protection of gene pools for future use, including reclamation of disturbed lands, breeding of genes into commercial species or development of new commercial products such as antibiotics.
- 2. Protection of rare or endangered species and their habitat.
- 3. Provision of travel corridors and resting places for migratory species.
- 4. Preservation of mature, stable climax ecosystems with their constitutent complete ecological complexity.
- 5. Providing benchmarks against which man-altered areas can be compared.
- 6. Conservation of large blocks of habitat for species that require extensive areas for breeding and survival.
- 7. Conservation of representative samples of different plant and animal habitats characteristic of each natural region.
- 8. Maintenance of habitat for wildlife and plants that require undisturbed natural areas.
- 9. Research areas for earth and life science studies.
- 10. Sources of groundwater recharge, low stream flow supplementation, flood peak reduction and headwater protection for hydrological systems.
- 11. Filtration and cleaning of air and water flows.
- 12. Conservation of soil and protection from erosion.
- 13. Protection of significant geological features.
- 14. Identification of lands with severe development constraints such as those on floodplains, steep and unstable slopes, or permanent wetlands.
- 15. Provision of areas for public education of resources and their management.
- 16. Maintenance of aesthetically pleasing environments.
- 17. Provision of commercial products such as outdoor recreation.

Cottonwood Consultants Ltd. was contracted by the Resource Evaluation and Planning Division of Alberta Forestry, Lands and Wildlife to undertake a study of Environmentally Significant Natural Areas in a portion of the Oldman River Region. The primary purpose of the study was to develop an information base that would be useful in planning exercises in the area. Concurrently, a study funded by the Oldman River Regional Planning Commission identified culturally significant sites and areas with high paleontological (fossil) potential (see Volume II of this report). The study area included the rural portions of the Counties of Warner and Lethbridge and the Municipal Districts of Cardston and Pincher Creek. The objectives of the study were:

- 1. To provide an inventory of environmentally significant areas of regional, provincial, national or international importance.
- 2. To evaluate the relative sensitivity of sites classed as environmentally significiant areas.
- 3. To develop management strategies for environmentally significant areas.

Areas considered environmentally significant included:

- 1. "Hazard" lands and areas which are unsuitable for development in their natural state such as floodplains, permanent wetlands, and steep and unstable slopes; or which pose severe constraints on types of development such as areas of artesian flow and aeolian surficial deposits.
- 2. Areas which perform a vital environmental, ecological or hydrological function such as acquifer recharge.
- 3. Areas which contain unique geological or physiographic features.
- 4. Areas which contain significant, rare or endangered species.
- 5. Areas which are unique habitats with limited representation in the region or are a small remnant of once large habitats which have virtually disappeared.
- 6. Areas which contain an unusual diversity of plant and/or animal communities due to a variety of geomorphological features and microclimatic effects.
- 7. Areas which contain large and relatively undisturbed habitats and provide sheltered habitat for species which are intolerant of human disturbance.
- 8. Areas which contain plants, animals or land forms which are unusual or of regional, provincial or national significance.
- 9. Areas which provide an important linking function and permit the movement of wildlife over considerable distance.

Several means of data presentation are used. The report is organized so that the user can get an overview of the major biophysical resources, management considerations, and future study needs as well as more detailed information on each environmentally significant area.

Areas of cultural significance are presented in a separate volume in summary, tabularized, and map form. Areas of sensitivity based on fossil (paleontological) potential are outlined on a separate map. Where site specific paleontological information is well-known, this information has been incorporated into the descriptions of environmentally significant natural areas.

Each of the environmentally significant natural areas is described in outline form so the reader can, at a glance, determine the following:

- 1. name of the area
- 2. location
- 3. major biophysical features which characterize the area
- 4. level of significance (regional, provincial, national, international)
- 5. background for determining level of significance
- 6. management considerations
- 7. references which will provide more scientific or detailed information should the user require it

Illustrations and a map are used to further portray each site.

Original references or copies have been provided to the client in file form, indexed by author and date for easier retrieval. In addition, a set of colour slides illustrating the natural sites is provided for each County or Municipal District.


To facilitate use by planners, the number of map types has been kept to a minimum:

- 1. environmentally significant areas (natural)
- 2. areas with major physical constraints
- 3. culturally significant areas (historical and archeological)
- 4. areas of paleontological sensitivity

Where available, more detailed locational data for sites within each significant area is provided in background reference material or in area descriptions.

2.0 DATA COLLECTION METHODS

- 2.1 Aerial Photograph Interpretation
- 2.2 Literature Review
- 2.3 Interviews
- 2.4 Field Surveys



2.0 DATA COLLECTION METHODS

Researchers involved in the natural history portion of the study included Cliff Wallis, Cleve Wershler, Ray Wershler, John Godfrey, Cheryl Bradley and Dave Spalding. Their research backgrounds included the fields of botany, zoology, and geology.

The following methods of collecting environmental data were employed:

- 1. Aerial photograph interpretation.
- 2. Reviews of published and unpublished information in government files and reports, scientific and popular publications, and consultant reports.
- 3. Interviews with experts and other knowledgeable persons.
- 4. Extensive field surveys.

2.1 AERIAL PHOTOGRAPH INTERPRETATION

Aerial photographs of the study area were evaluated at the beginning of the project. Complete 1981 and 1982 coverage in black and white was available at a scale of 1:60,000. Colour coverage from 1984 and 1985 was available at a scale of 1:20,000 or 1:30,000 for southern and western portions of the study area.

Cultivated or otherwise intensively disturbed lands were noted on 1:50,000 scale National Topographic System base maps. Natural sites less than 160 acres in extent were not mapped unless there were readily identifiable major features. In areas of native vegetation, more detailed evaluations of the landscape and habitat features were made. Specifically, the following types of areas were searched for:

- 1. areas of vegetation diversity
- 2. major rock outcrops
- 3. major spring/seepage areas
- 4. sand dune areas
- 5. extensive riparian woodland and shrubbery
- 6. lightly grazed grasslands
- 7. extensive areas of foothills aspen parkland
- 8. extensive areas of foothills grassland
- 9. areas with interesting or unusual landscape features
- 10. major marshes and wetlands
- 11. major stands of old-growth forest

The next step involved interpretation of bedrock geology and surficial geology maps. Major features noted included:

- 1. wind deposits
- 2. outwash sands and gravels
- 3. drumlin fields
- 4. eskers and kames
- 5. bedrock outcrops
- 6. unglaciated areas
- 7. alluvial fans

Representative field study sites were identified to enable reconnaissance of as many of the geological features and natural habitats as possible. In addition, the natural condition of some areas was unclear from aerial photographs. Where these fell within larger natural landscapes, they were targeted for field checking.

2.2 LITERATURE REVIEW

Alberta Fish and Wildlife reports, files and key area maps were surveyed in the Lethbridge regional office and in the non-game section in the Edmonton head office. Canadian Wildlife Service, Alberta Forestry, Lands and Wildlife (including the Natural Areas Program), Alberta Environment, Alberta Culture and Alberta Recreation and Parks reports were also reviewed.

Numerous natural history articles, reports and books were also surveyed and relevant information was noted for further field checking and for incorporation into the final report.

2.3 INTERVIEWS

Government personnel were interviewed during and after the literature review sessions at the various agency offices. In addition to these interviews, several non-government specialists with specific knowledge were contacted and their contributions are gratefully acknowledged:

- D. Borneuf Hydrogeology
- M. Stark and C. Weir Wildlife
- R. Barendregt and C. Beaty Geology
- J. Kuijt and J. Packer Rare Plants
- C. Bradley Fisheries

In addition, local residents and naturalists were interviewed and provided valuable insights into current and historic aspects of the life and landscapes.

2.4 FIELD SURVEYS

Field surveys were carried out to check boundaries of natural areas, and to confirm the significance of potential sites identified from aerial photograph interpretation, literature reviews and interviews.

Field work was undertaken in several stages from late May to late January, with the majority occurring from June through early September. Breeding bird surveys were completed by mid-July. Rare plant surveys were undertaken throughout the growing season and were based on a knowledge of rare plant habitats and phenology. Limited winter surveys of ungulate wintering areas were undertaken in late January. Geological and landscape information was collected throughout the snow-free portion of the study period.

Photographs were taken of most sites and field notes were taken, noting the major characteristics and plants, animals and interesting geological or landscape features observed. Field site evaluations involved a subjective evaluation based on professional judgement and a limited amount of formalized data collection. Field evaluations were later reviewed taking into account information available from literature reviews and interviews.


3.0 OVERVIEW OF NATURAL FEATURES

3.1 The Physical Setting

- 3.1.1 Porcupine Hills
- 3.1.2 Rocky Mountain Foothills
- 3.1.3 Great Plains

3.2 The Living Component

- **3.2.1 Grassland Habitats**
- **3.2.2 Parkland Habitats**
- 3.2.3 Rocky Mountain Habitats



3.0 OVERVIEW OF NATURAL FEATURES

The study area lies in one of the most diverse parts of Alberta and includes a wide variety of plains and mountain landscapes and habitats. The following is a summary of the major physical landscapes and natural regions of each of the administrative districts in the study area:

M.D. of Pincher Creek

Physical Landscape	s – Rocky Mountains, Foothills, Porcupine Hills, Great Plains
Natural Regions	- Montane, Foothills Parkland, Foothills Grassland, Mixed
	Grassland (minor component)

M.D. of Cardston

Physical Landscapes – Foothills, Great Plains					
Natural Regions	 Foothills Parkland, Foothills Grassland, Mixed Grassland (minor component), Montane (minor component) 				

County of Warner

Physical Landscape	– Great Plains
Natural Regions	- Foothills Grassland, Mixed Grassland

County of Lethbridge

Physical Landscape – Great Plains Natural Region – Mixed Grassland

3.1 THE PHYSICAL SETTING

The physical setting is described in some detail by Beaty (1975) and numerous geological reports. Southwestern Alberta can be divided into three major physical landscapes:

- 1. Porcupine Hills which, while similar in elevation and gross form, lack the extensive folding and faulting of the Foothills and are structurally distinct.
- 2. Rocky Mountain Foothills which are characterized by intensively folded and faulted terrain with high ridges.
- 3. Great Plains which are underlain by essentially flat-lying rocks which have been modified extensively by glacial action and are dissected by major river valleys and glacial spillways.

3.1.1 Porcupine Hills

The Porcupine Hills rise abruptly from the plains to over 1600 m. The lower southwest and south slopes and a tiny portion of the unglaciated plateau occur in the northwest part of the study area. The Porcupine Hills are directly underlain by the thick cross-bedded sandstones of the Tertiary Porcupine Hills Formation which do not have the extensive folding of Foothills strata.

3.1.2 Rocky Mountain Foothills

The Rocky Mountain Foothills in this part of Alberta are greatly compressed in an east-west direction and are no more than 25 km in width. The ridges generally trend in a northwest-southeast direction with drainage occurring in the intervening valleys. A notable exception is the Whaleback area where the ridges are aligned north-south. Elevations are in the 1300 to 1800 m range. The region is dissected by numerous stream valleys draining into the St. Mary, Belly, Waterton, Castle, Crowsnest and Oldman Rivers.

Closer to the Front Ranges, the bedrock geology of the Foothills becomes very complex, characterized by extensive thrusting and faulting of numerous distinctive formations. The bedrock is comprised of sandstones and shales of the Belly River, Wapiabi, Bighorn, Blackstone and Crowsnest Formations of Upper Cretaceous age. A few areas of Lower Cretaceous shales and sandstones are found along the western fringe. These belong to the Blairmore Group and Kootenay Formation.

Because of the abundance of steep ridges in the Foothills, exposed bedrock and colluvium (slope deposits formed from eroding materials) characterize much of these uplands. In the valleys and along the lower slopes, the surficial deposits are the result of both continental and Cordilleran glaciation, the former most prevalent closer to the Plains and the latter most prevalent westward nearer the Rocky Mountains. Large rocks, some up to 10 m in length, form a distinctive line of glacial erratics stretching from the Whaleback area south and east into the plains areas on Milk River Ridge.

One high elevation area remains unglaciated -- Mokowan Butte in the M.D. of Cardston.

3.1.3 Great Plains

The Great Plains are quite distinct from the other units. While large areas are essentially level, there are significant areas of strongly rolling topography and major highlands on the Milk River Ridge and the lower slopes of the Sweetgrass Hills. Elevations range from 875 m along the eastern boundary of the study area to 1400 m on the highest portions of the Milk River Ridge.

While the Foothills, Porcupine Hills and Rocky Mountains strongly exhibit their bedrock characteristics at the surface, the Plains owe their surface character primarily to events surrounding glaciation. These surficial features include: a variety of moraines, glacial lake basins, meltwater channels and spillways, dune fields, eskers and kames, drumlinized terrain, and outwash plains.

Unglaciated areas, capped by Tertiary gravels, are found on the southwestern part of the Milk River Ridge in the M.D. of Cardston. These features are rare on the plains in Canada.

Along the stream valleys of the Milk, Oldman and Little Bow Rivers, and along glacial spillways such as Verdigris, Chin, Middle and Etzikom, there are local areas of eroded bedrock some of which have a characteristic "badlands" appearance. A number of these spillway channels are very distinctive and include some of the best examples in Alberta. Massive slumping is found along portions of the Oldman River in the County of Lethbridge. Spectactular areas of eroded sandstone rock formations are found in the Writing-on-Stone area in the County of Warner.

The Plains region is underlain by Tertiary and Cretaceous, marine and non-marine, sandstones and shales of the Belly River, Willow Creek, Oldman, Bearpaw, Blood Reserve, St. Mary, Foremost, Milk River, and Pakowki Formations. These outcrop along the major stream valleys. A small area of marine sandstone and shale of the Alberta Group outcrops on the lower slopes of the Sweetgrass Hills in the County of Warner. Some type geological sections (Blood Reserve, Milk River, Oldman Formations) have been described from the study area and significant fossil sites, including type collection localities, are also known.

3.2 THE LIVING COMPONENT

The study area includes representation from the following natural regions:

Grassland Natural Region - Foothills and Mixed Grassland Sections

Parkland Natural Region - Foothills Section

Rocky Mountain Natural Region – Montane Section

The general vegetation and wildlife of the western portion of the study area is described in some detail by Kuchar (1973) and Wallis (1980).

3.2.1 Grassland Habitats

The dry Mixed Grassland occurs in the Great Plains region and at lower elevations along the Oldman River valley part way into the Foothills. Spear grasses (<u>Stipa</u> spp.) and wheat grasses (<u>Agropyron</u> spp.) predominate. Plant and animal species in Mixed Grasslands have adapted to a variety of grazing regimes ranging from light to extremely heavy (Wallis 1982). Detailed descriptions of Mixed Grassland vegetation can be found in Coupland (1950).

Inhabitants of these dry grasslands include typical Mixed Grassland plants and animals. Some areas are important habitat for Antelope and provide feeding areas for rare or threatened birds of prey like the Ferruginous Hawk and Burrowing Owl. Rare plants and animals tend to concentrate in sand plains and sane dunes, badlands, and along the rims of valleys and coulees.

Along the eastern flank of the Foothills, the lower slopes of the Sweetgrass Hills, and on the summit of the Milk River Ridge, Mixed Grassland gives way to lusher Foothills Grassland which is dominated by fescue grasses (Festuca spp.) and oat grasses (Danthonia spp.). Foothills Grasslands are forb rich and have some of the best spring flower displays in Alberta. More detailed descriptions of this vegetation type can be found in Moss and Campbell (1947). Native plants and animals in Foothills Grasslands appear more adapted to lighter grazing regimes than those lifeforms found in the Mixed Grasslands. The uncommon Baird's Sparrow is found in some of the lightly grazed level grasslands of the Milk River Ridge. A number of sites are also key Mule Deer, White-tailed Deer and Sharp-tailed Grouse habitat. Rare plants are most prevalent in unglaciated areas of the Milk River Ridge and in moister swales and creeksides where native plant species still predominate.

Wetlands are locally numerous, especially in areas of rolling topography such as the hummocky moraine areas west of the Milk River Ridge in the Kimball area and on the Palmer Ranch between the Waterton and Belly Rivers. Most large water bodies are man-made or manmaintained, the largest of which are the Waterton, St. Mary, and Milk River Ridge Reservoirs. Permanent wetlands are more numerous in the Foothills Grasslands than in the Mixed Grasslands. Those of the Mixed Grasslands tend to be more alkaline and temporary. Many of these wetlands are important for waterfowl production and migration and support a variety of marsh birds. A few sites provide important shorebird habitat.

Riverside (riparian) woodlands are confined to the major streams -- extensive woodlands are very localized. Plains cottonwood (<u>Populus</u> <u>deltoides</u>) dominates further out onto the Plains in the Mixed Grassland region and is found along portions of the Oldman River near Lethbridge and along the Milk River near Writing-on-Stone Provincial Park.

The narrow-leaved cottonwood (<u>Populus angustifolia</u>) forests along the St. Mary, Belly, Waterton and Oldman Rivers are unique in Canada. They are ideally suited to compete in the gravelly sites of fast river environments with their rapidly shifting channels which are characteristic of southwestern Alberta's rivers. Riparian areas are typically diverse with habitats ranging from newly-forming sand and gravel bars to low and tall shrub thickets, grassland, open-growth cotton-woods, cottonwoods with a dense shrub understory, and abandoned channel wetlands. These habitats are dependent on major flood events for renewal. More detailed descriptions of these plant communities can be found in Shaw (1976).

Riparian habitats are some of the most productive breeding bird habitats in the semi-arid plains. About three-quarters of birds occurring in Alberta's Grassland region use riparian habitats for some portion of their life cycle (Wallis 1982). Some uncommon birds like Black-headed Grosbeaks are found in these habitats. Colonies of Great Blue Herons nest in a few of the riparian woodlands.

Other valley habitats such as badland outcrops and eroded banks are important for birds of prey including the threatened Ferruginous Hawk. The diverse valley environments also support significant deer populations.

9

Streams flowing through parts of the Foothills Grassland are important for sport fish (see description under Rocky Mountain Habitats). While more widely distributed fish species characterize the Mixed Grassland rivers and reservoirs, several rare fish are found in the Milk River drainage. These include Finescale Dace, Silvery Minnow, Brassy Minnow, Stonecat and Mottled Sculpin. The last species has also been found in the upper portions of the St. Mary's River.

Significant areas of Mixed Grassland still persist in the County of Warner along portions of the Milk River, however, most of the native Mixed Grassland vegetation has been converted to cropland.

Sizeable areas of Foothills Grassland are found in the County of Warner and M.D. of Cardston on the higher portions of the Milk River Ridge and in the Carway area. These are some of the most extensive areas of this grassland type in Canada (Coupland 1973).

There is locally heavy grazing in the grasslands. Heavy grazing is the major disturbance in riparian habitats -- few areas of ungrazed or lightly grazed riparian vegetation remain.

3.2.2 Parkland Habitats

Very thin bands of Foothills Parkland form the transition between the Montane woodlands and the Foothills Grasslands. Aspen (Populus tremuloides) is the dominant tree with balsam poplar (Populus balsamifera) occurring on wetter sites. The grassland of the Foothills Parkland is dominated by Foothills Grassland species. Detailed descriptions of the vegetation can be found in Lynch (1955). The change from grassland to coniferous forest occurs over distances as small as a kilometre and seldom occurs over distances greater than a few kilometres.

Both the Foothills Parkland and Foothills Grassland are considerably different from their Central Parkland and Northern Fescue Grassland counterparts in central Alberta. The southwestern Alberta vegetation types are considerably richer and have many significant species of plants. A substantial number are either rare in Alberta or rare in Canada. The woodlands and wetland complexes support a diversity of birdlife including uncommon birds like the Black-headed Grosbeak. Some areas are important Mule Deer, White-tailed Deer and Elk habitat.

Wetlands, especially permanent ones, are relatively common in this region compared to the Mixed Grassland. A handful of these support breeding populations of rare Trumpeter Swans.

Few sizeable areas of Foothills Parkland remain. Most have been "improved" for pasturage or converted into hay or cropland. Introduced grasses such as brome (Bromus inermis) and timothy (Phleum pratense) have been seeded into or have invaded many of the natural grasslands in this region.

Streams flowing through this region are important for sport fish (see description under Rocky Mountain Habitats).

3.2.3 Rocky Mountain Habitats

Habitats typical of the Montane section of the Rocky Mountain Natural Region are prevalent in the Porcupine Hills and along the Foothills. There is a mosaic of coniferous and deciduous woodland, willow shrubbery, moist grasslands, and dry ridges. Open stands of Douglas fir (<u>Pseudotsuga menziesii</u>) and lodgepole pine (<u>Pinus contorta</u>) characterize the forests. Spruce (<u>Picea spp.</u>) only occurs on the wettest and most sheltered sites. Limber pine (<u>Pinus flexilis</u>) is common on the drier ridges. Grasslands are most common on the south and west-facing slopes while deciduous woodlands occur on deeper soils along the valleys. Grasslands and deciduous woodlands support many of the species found in the Foothills Grassland and Foothills Parkland. Wetlands are quite localized in the Montane region. More detailed descriptions of montane vegetation types can be found in Moss (1944). There is a high potential for uncommon plants and animals throughout this region. Montane and other habitats in southwestern Alberta support a large portion of rare species. Some are confined to a handful of very specific sites while others occur more widely.

The diverse vegetation provides key habitat for Mule Deer, White-tailed Deer, Elk, Moose and, at higher elevations along the edge of the Rocky Mountains, Bighorn Sheep. Some of Alberta's largest wintering populations of Elk are found in the Montane zone in the M.D. of Pincher Creek.


Many of the streams flowing out of the mountains are important habitats for sport fish. Several species of exotic trout have been introduced successfully into southwestern streams running through the Montane, Foothills Parkland, and Foothills Grassland regions. Native Cutthroat Trout and Mountain Whitefish are also characteristic of these streams and the upper Milk River. Cold, clear water, high levels of dissolved oxygen, abundant food, and clean gravel for spawning make these streams productive. The Oldman river system above Brocket provides some of the best stream angling in Alberta and is rated a provincially important sport fishery. Spawning occurs throughout this section of the Oldman River and its tributaries, wherever there is adequate water and a clean gravel substrate.

With the exception of some cultivation along valleys and some minor logging operations, much of the Rocky Mountain habitat in the study area remains intact. The principal disturbances within the natural habitats include roads, gas wells and pipelines, and locally heavy cattle grazing.

가 가 가 있는 것이다. 이 가 있는 것이다. 가 있는 것이다. 가지 않는 것이다. 가지 않는 것이다. 가지 않는 것이다. 가지 않는 것이다. 이 가지 않는 것이 가 있다. 이 가지 않는 것이 가 있 이 가지 않는 것이다. 이 가지 않는 것이 같은 것이 같은 것이 가지 않는 것이다. 가지 않는 것이 있는 것이다. 이 가지 않는 것이 같은 것이 같은 것이다. 이 가지 않는 것이 같은 것이 같은 것이 이 가지 않는 것이다. 이 가지 않는 것이 같은 것

4.0 EVALUATION OF ENVIRONMENTALLY SIGNIFICANT AREAS

- 4.1 Criteria for Environmentally Significant Areas
- 4.2 Level of Significance
- 4.3 Areas with Major Physical Constraints



4.0 EVALUATION OF ENVIRONMENTALLY SIGNIFICANT AREAS

Eagles (1984) stresses the need to have a standardized set of criteria for evaluating Environmentally Significant Areas (ESA's). These criteria fulfill several functions:

- 1. They allow a relatively systematic comparison of different sites and allow ranking schemes to be developed.
- 2. They help to outline the importance of sites to decision makers.
- 3. They stimulate research efforts towards refinement of definitions and concepts of significance.
- 4. They help to ensure similar approaches in other jurisdictions.
- 5. They aid in the process of boundary delineation as only those features that fulfill the criteria are included.

4.1 CRITERIA FOR ENVIRONMENTALLY SIGNIFICANT AREAS

Under the terms of reference, areas which had the following attributes were to be considered for this study:

- 1. "Hazard" lands and areas which are unsuitable for development in their natural state such as floodplains, permanent wetlands, and steep and unstable slopes; or which pose severe constraints on types of development such as areas of artesian flow and aeolian surficial deposits.
- 2. Areas which perform a vital environmental, ecological or hydrological function such as acquifer recharge.
- 3. Areas which contain rare or unique geological or physiographic features.
- 4. Areas which contain significant, rare or endangered plant or animal species.
- 5. Areas which are unique habitats with limited representation in the region or are a small remnant of once large habitats which have virtually disappeared.
- 6. Areas which contain an unusual diversity of plant and/or animal communities due to a variety of geomorphological features and microclimatic effects.
- 7. Areas which contain large and relatively undisturbed habitats and provide sheltered habitat for species which are intolerant of human disturbance.
- 8. Areas which provide an important linking function and permit the movement of wildlife over considerable distances, including migration corridors and migratory stopover points.

To the above, the following criteria were added based on a review of Eagles (1984) and the criteria established for the Calgary Region ESA's (Calgary Regional Planning Commission 1983):

- 9. Areas that are excellent representatives of one or more ecosystems or landscapes that characterize a natural region.
- 10. Areas with intrinsic appeal due to widespread community interest or the presence of highly valued features or species such as game species or sport fish.
- 11. Areas with lengthy histories of scientific research.

Size played some role throughout the evaluation. Areas were not initially rejected because of size, however, in the final analysis, some areas were only considered of local significance if they were relatively small areas and several larger areas of the same feature were available elsewhere in the region. As most of the areas have experienced some degree of disturbance (roads, oil and gas development, pipelines, grazing, logging), sites were not eliminated unless the natural vegetation cover had been completely removed. Several key areas designated on Alberta Fish and Wildlife maps are now cultivated. These include some waterfowl production areas which have been drained. Such sites have not been shown as ESA's, however, some have good potential for wetland restoration and development. Except for small inclusions, cultivated lands included in Fish and Wildlife's key ungulate areas have not been shown as ESA's in this study. This distinction is made as cultivated lands are abundant and increasing whereas natural habitats are most restricted and decreasing in areal extent.

Although they have been used in other jurisdictions, aesthetic factors were not used as a primary criteria for evaluating sites in the study area. However, many of the diverse landscapes and habitat areas are aesthetically pleasing to many people and add to the value of the ESA's. All areas with regionally, provincially or nationally significant, aesthetically pleasing natural landscapes have been identified as ESA's based on other criteria.

4.2 LEVEL OF SIGNIFICANCE

Evaluating areas in terms of their level of significance requires considerable knowledge of significant features outside the jurisdiction under study. In some cases, this is facilitated by lists of rare, threatened and endangered species (Wershler 1985; Wallis 1977; and Packer and Bradley 1984) or evaluations of natural ecosystem complexes or landscapes (Coupland 1973; Cottonwood Consultants 1983) which are available at provincial, national and international levels. In some fields, notably geology, there have been very few studies which summarize the significance or distribution of features. In these cases, professional judgement by <u>several</u> researchers has been used to determine the level of significance. The history of assigning significance levels shows that areas are generally underrated. As more information and methods of evaluation become available, then levels of significance can be altered accordingly.

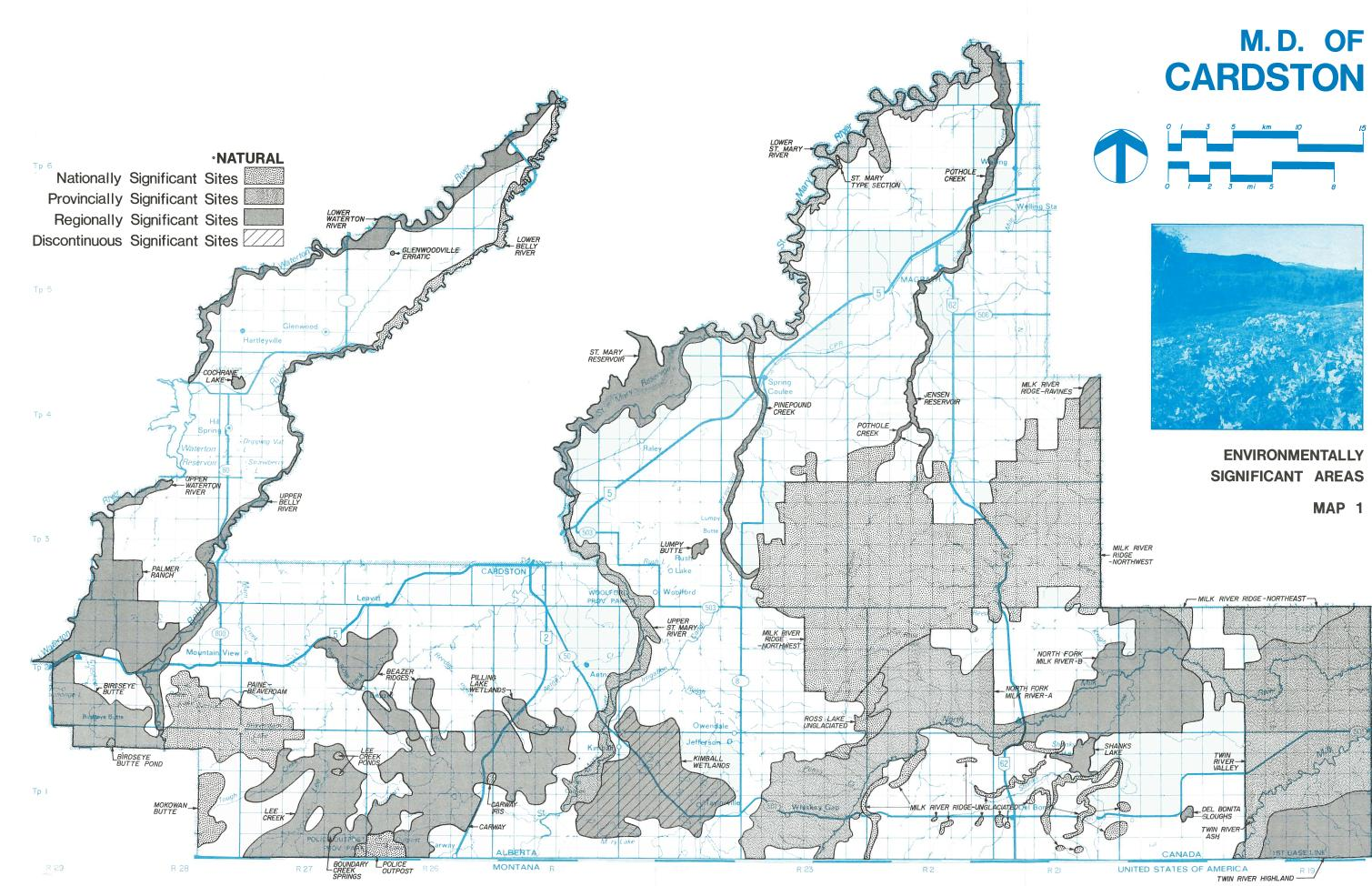
With the exception of "hazard" lands, ESA's in the study area were further subdivided on the following basis:


Significance Level	Criteria	
Regional	Features which are of limited distribution or are the best examples of a feature in the Oldman River Region.	
Provincial	Features which are limited in distribution at a provincial level or which are the best examples of a feature in Alberta.	
National	Features which are limited in distribution in Canada or which are the best or only representatives at a national level.	
International	Features which are unique in the world.	

Map 1 shows the locations of Nationally, Provincially and Regionally Significant Sites in the Municipal District of Cardston.

Included in the areas of regional significance are:

- 1. Extensive areas of native grassland.
- 2. Key areas for Mule Deer, White-tailed Deer, Elk, Bighorn Sheep, Antelope, Moose, Sharp-tailed Grouse, Great Blue Herons and colonial nesting waterfowl.*
- 3. Production and staging areas, including man-made reservoirs, for waterfowl or shorebirds.*
- 4. Nesting and feeding areas for birds of prey.





- 5. Diverse areas of natural habitat.
- 6. Habitats which support significant populations of plants or animals which are rare in the Oldman River Region.
- 7. Landforms, landscapes or geological features which are rare in the Oldman River Region.
- 8. Landforms, landscapes or geological features which remain in a natural state and which are the best examples of their types in the Oldman River Region.
- 9. Areas which perform a significant aquifer recharge function.

*Note:

Where sufficient information is available, some of these areas have been upgraded in significant level.

Included in the areas of provincial significance are:

- 1. Relatively undisturbed and sizeable remnants of natural habitats which, elsewhere in Alberta, have mostly been disturbed by grazing or logging.
- 2. Habitats which support significant populations of plants or animals which are rare in Alberta.
- 3. Landforms, landscapes or geological features which are rare in Alberta.
- 4. Landforms, landscapes or geological features which remain in a natural state and which are the best examples of their types in Alberta.
- 5. Native plant communities or habitat assemblages which are the best examples of their type in Alberta.
- 6. Rivers which are among the best sport fish production streams in Alberta.
- 7. Critical overwintering areas for significant populations of snakes.

Included in the areas of national significance are:

- 1. Areas which support some of the largest or only populations of rare plants or animals in Canada.
- 2. Relatively undisturbed and sizeable remnants of natural habitats which, elsewhere in Canada, have mostly been disturbed by grazing or logging.
- 3. Habitats for significant populations of plants or animals which are rare in Canada.
- 4. Landforms, landscapes or geological features which are rare in Canada.
- 5. Landforms, landscapes or geological features which are the best examples of their types in Canada.
- 6. Rivers which are among the best sport fish production streams in Canada.
- 7. Areas which support significant populations of threatened wildlife.
- 8. Areas which support natural habitat types which are rare in Canada.

Included in the areas of international significance are:

- 1. Areas which are type collection localities for fossils, plants or animals.
- 2. Areas which are type localities for descriptions of geological formations.

"Significant populations" of rare plants or animals generally refers to populations which are self-sustaining. Occurrences of individuals or single nest sites are not considered significant unless they are one of very few localities for the species.

Areas of local significance are not presented on the maps. These are areas which may be important in a limited part of the Oldman River Region but which do not have sufficient biophysical resources to allow consideration at the regional level.

4.3 AREAS WITH MAJOR PHYSICAL CONSTRAINTS

Areas with major physical constraints or "hazard" lands include lands with the following characteristics:

- 1. floodplains
- 2. steep and unstable slopes
- 3. permanent wetlands
- 4. aeolian (often sand dune) areas
- 5. areas of artesian flow

Map 2 shows the locations of various types of "hazard" lands in the Municipal District of Cardston.

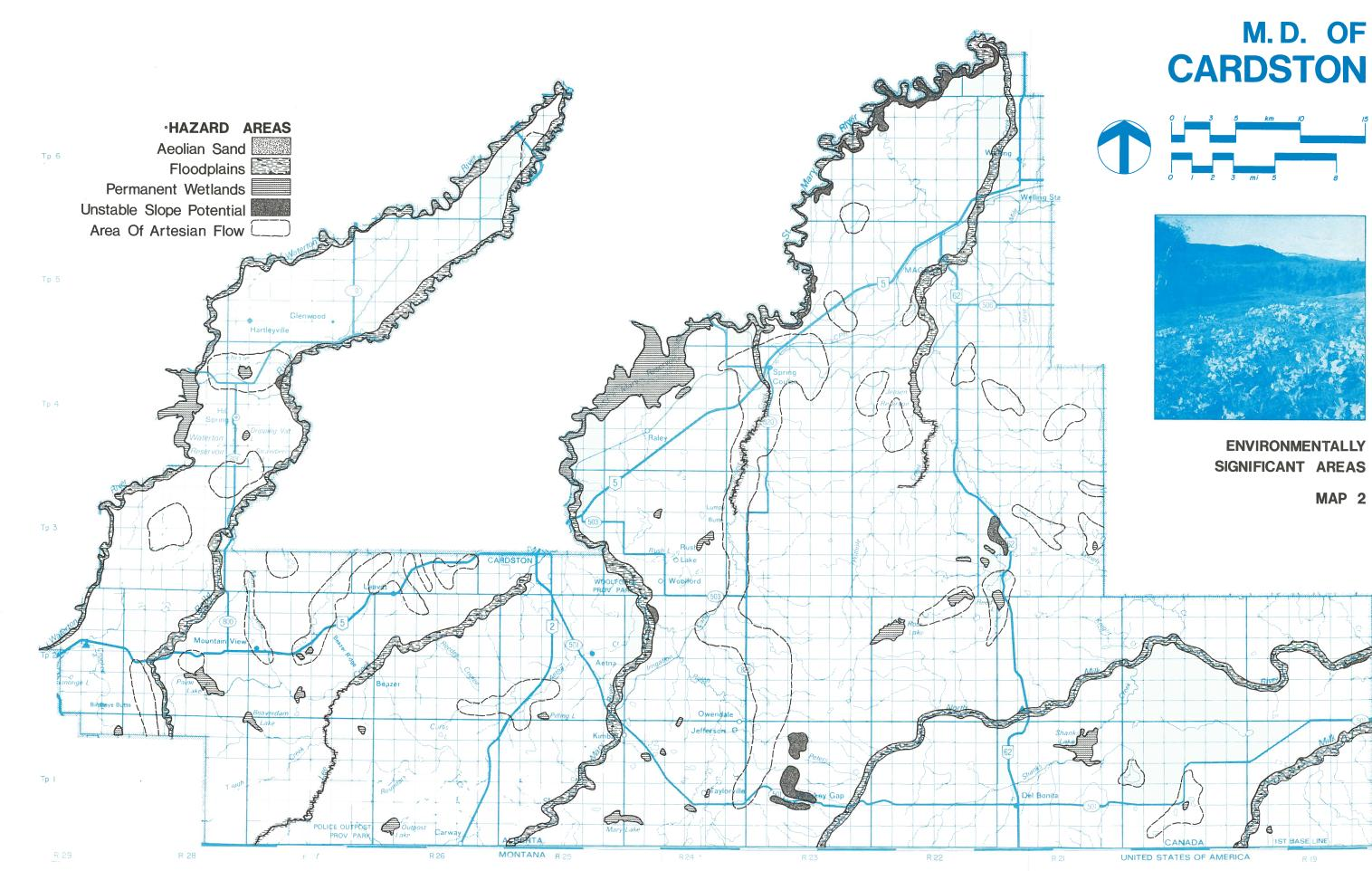
There is a history of significant flooding along the major rivers in the study area. All streams with mountain headwaters and those which are known to have experienced major flooding have been identified on the map showing areas with major physical constraints.


There are many steep slopes in the study area, however, not all are particularly hazardous. Because of non-environmental considerations, it is likely that the steepness of slope will limit development in most of these areas. Slopes identified as "hazards" in this study are both steep and unstable. Many of these occur on unconsolidated glacial lake deposits along the major river valleys in areas where recent slumping is apparent.

Permanent wetlands are unsuitable for the majority of developments.

Aeolian (dune sand) areas have been identified from surficial geology maps (Stalker 1955, 1958, 1961, 1962, 1965; Harrison 1976; and Shetson 1980). Due to the ease with which soils on these sites can be eroded, significant problems could arise should the natural vegetation be removed.

Areas of artesian flow have been identified from hydrogeology maps (Ozoray and Lytviak 1974; Tokarsky 1974; and Borneuf 1976). These are subsurface features which can create major and costly problems during construction or excavation, particularly if they are in low-lying areas.






5.0 MANAGEMENT OF ENVIRONMENTALLY SIGNIFICANT AREAS

5.1 Guiding Principles

5.2 Site Management Plans

5.3 Specific Management Considerations

- 5.3.1 Significant Natural Landscapes
- 5.3.2 Significant Wildlife Habitats
- 5.3.3 Key Fish Habitats
- 5.3.4 Other Considerations for Areas of Biological Importance
- 5.3.5 Significant Geological Sites
- 5.3.6 Areas with Major Physical Constraints



5.0 MANAGEMENT OF ENVIRONMENTALLY SIGNIFICANT AREAS

The appropriate management of Environmentally Significant Areas (ESA's) is one essential component of a general environmental management strategy. Considering the extent of these resources and the compatibility of many existing land uses, it would neither be feasible nor desirable to achieve conservation goals through direct government ownership and control.

The various administrative agencies can provide assistance in the conservation of these sites through Integrated Plans, General Municipal Plans, Area Structure Plans, Area Redevelopment Plans and Land Use By-laws. However, many land use practices, especially those on private lands, are not regulated at any level of government. Success in meeting objectives for ESA's on these lands can only be achieved through cooperative approaches with private landowners. Administrative agencies can provide support in these situations through information programs and acting as sources of resource information.

Key elements of ESA management include:

- 1. The integration of ESA conservation into existing administrative structures.
- 2. The maintenance of an environmental data base.
- 3. The development of administrative staff expertise in environmental management.
- 4. The use of environmental education to foster public awareness.

Effective ESA management will ensure the long-term maintenance of the area's features. Intensive manipulation may be necessary in a few instances but the most frequent management activity will probably be to guard against negative impacts. The specific management approaches to each ESA should be based on the requirements and sensitivities of the area's features.

5.1 GUIDING PRINCIPLES

Some guiding management principles have been set forth by Eagles (1984):

- 1. No major development should be permitted in ESA's due to detrimental impact on physical constraints.
- 2. Certain developments may be carried out subject to environmental impact analysis and appropriate mitigation if no feasible alternatives are available.
- 3. Long-term resource protection and management (and therefore long-term economic benefits) should have priority over short-term economic gains which result in the loss of future options.
- 4. Recognition of a site as an ESA does not imply that it will be purchased by a public agency or that it is open for public use.
- 5. Maintaining an environmental data bank is useful.
- 6. In-depth studies may be necessary in those areas that are subject to development threats in the near future. Proactive actions are preferable to reactive ones.
- Further precision in delineating boundaries of ESA's can be obtained by more detailed field surveys. Environmental impact assessments can provide data that are useful for detailed boundary delineation, comparison of alternatives, assessment of long-term consequences, and development of management plans.
- 8. Buffers may be necessary but cannot be designed until the proposed activity is known and its impacts assessed.

- 9. Information dissemination is an important feature. Agencies and individuals cannot fully assist with site management if documentation is lacking. Publish ESA maps and supporting data so that all interested and involved parties, especially landowners, can be made aware of the features, their significance and management considerations.
- 10. ESA's should appear as a land-use designation in official plans and zoning by-laws, and not as an overriding development control over a variety of land use designations.
- 11. Appropriate procedures and staff must be available to ensure effective implementation and supervision of policies, plans and regulations.
- 12. Regulations, by-laws and policies should permit innovative approaches, including management agreements with owners of ESA's.

Some legal considerations have also been outlined by Eagles (1984):

- 1. A balance must be made between the land development rights of the landowner and the ecological common property rights of the public.
- 2. It is necessary to shift proposed incompatible uses out of ESA's.
- 3. An attempt should be made to allow private economic land use while limiting negative environmental impact. This is preferable to outright activity prohibition. The amount of restriction should not be greater than necessary.
- 4. ESA management should be integrated with other resource management efforts such as recreation, forestry and agriculture.
- 5. Regulation should be applied fairly and equally in private as well as government activities.
- 6. Local policy plans should contain broadly-based resource management policies as well as specific ESA policies.
- 7. Adjacent administrative districts should be encouraged to develop similar programmes to ensure consistency across jurisdictions.

5.2 SITE MANAGEMENT PLANS

Ultimately, it may be desirable to develop site management plans for each ESA. The first step is to determine management objectives such as protecting ecological diversity, maintaining or enhancing populations of rare species, increasing habitat diversity, commercial product exploitation and water level manipulation. Next, a detailed biophysical inventory of the ESA and adjacent lands should be carried out, and the current level and type of human impact should be documented. Based on this, management priorities for each feature (e.g. landform, process, species, habitat type) can be established including:

- · level of alteration allowed or encouraged
- preferred amount of resource extraction
- methods of reducing harmful uses
- manipulative methods (e.g. burning, cutting, damming, grazing)
- protective methods (e.g. fencing, education, wardens)

Once the management priorities have been defined, then the various interested parties should cooperate in developing suitable arrangements to manage each site. Through simple techniques of encouragement, provision of information, and legal agreements, many management objectives can be met provided landowners are sympathetic.

5.3 SPECIFIC MANAGEMENT CONSIDERATIONS

In the Calgary Region ESA study several recommendations with respect to management of the major types of ESA's were made (Calgary Regional Planning Commission 1983). For natural sites, major types included significant natural landscapes, significant wildlife habitats, key fish habitats, and other areas of biological importance. To these we have added significant geological sites.

More detailed discussions of fire, grazing, off-road vehicle use and buffer zones with respect to the management of "natural areas" can be found in Bradley (1984).

5.3.1 Significant Natural Landscapes

Residential developments, extraction activities, transportation and utilities corridors, and cultivation are not compatible with the maintenance of the natural character of significant land-scapes. The subdivision of a natural landscape into a number of parcels undermines ecological processes in the area. Properly sited individual dwellings may not greatly affect an area's overall character.

Highway commercial development, trailer parks, most commercial campgrounds, amusement attractions, all forms of non-extractive industrial development and intensive forms of agriculture, such as feedlots, poultry farms and nurseries are also considered incompatible with maintaining significant natural landscapes.

Commercial land uses such as guest ranches and destination resorts, which seek to conserve a large component of the natural landscape, may be quite appropriate provided that development and siting proceed in an environmentally responsive manner.

In some cases, buffer zones adjacent to significant natural landscapes may be needed to help screen these areas from adjacent residential, agricultural or industrial activities. Examples include the location of upland residences sufficiently far away from edges of significant natural valleys so that they are not visible from valley bottom positions. This will also provide the added benefit of avoiding soil stability problems which are encountered in several valley situations.

Recreation is often an important activity in natural landscapes. The effect on terrain, vegetation and wildlife can be significant. Some of the problems include garbage and human waste disposal and damage caused by all-terrain vehicles, illegal hunting and vandalism. While most land management and administrative agencies have limited powers in recreation management, they can help by:

- 1. Providing forums for landowners and recreationists to discuss their concerns and cooperate in formulating solutions such as designed access sites and designated travel routes.
- 2. Monitoring or coordinating the monitoring of recreational use in ESA's.
- 3. Providing funds for basic facilities and improvements, such as fencing and signage, which would help maintain environmental quality in ESA's on which landowners are permitting public access.

5.3.2 Significant Wildlife Habitats

Many of the management considerations discussed for natural landscapes would also benefit significant wildlife habitats. Alberta Fish and Wildlife maintains and updates its key area maps on a regular basis and keeps some of this information confidential. Potential changes in land use in ESA's should be discussed with Fish and Wildlife to determine any additional considerations beyond those expressed in this document. Some of the major wildlife management approaches are outlined below. Riverside (riparian) woodland and shrub habitats are extremely important for deer and many species of migrating and nesting birds. Because of heavy grazing, water storage projects, cultivation of bottomlands, and stream flow regulation, these habitats have become some of the most threatened ecosystems in arid and semi-arid regions of the world (Johnson et al 1985; Boldt et al 1978; Tubbs 1980). Bradley and Smith (1986) suggest that, without adequate consideration, these habitats may become extinct by the end of the next century. Regeneration of these habitats is dependent upon major flood events. Channelization and stream flow regulation can have serious negative impacts on ecosystem survival. Water storage projects and cultivation are not compatible with maintenance of these habitats. Gravel operations and road-building can be mitigated to prevent large-scale negative changes in riparian habitats.

Heavy grazing, particularly during early stages of cottonwood development, has been cited as a major cause of habitat loss in other jurisdictions (Gjersing n.d.; Smith and Flake 1981). High livestock densities associated with many rest-rotation systems may cause more damage to woody vegetation than other grazing systems. Complete rest for degraded riparian areas from livestock grazing may be required (Platts 1978) to re-establish healthy native plant communities. Severson and Boldt (1978) suggest that winter use of these habitats is less detrimental than use in other seasons. Kusler (1985) provides a model statute for riparian habitat management.

Big game species such as Bighorn Sheep, Elk, Mule Deer, Moose, White-tailed Deer and Antelope are highly valued species. Protection of critical wintering ranges and protecting animals from disturbance while on those ranges are important management considerations. Certain resource activities may be compatible in certain seasons but not during others. In many instances, the best methods of conserving big game habitat are to maintain natural habitat through native rangeland ranching operations or other non-intensive land uses.

Controlled burning should be considered in certain areas which have been protected from fire for so long that the habitat quality has deteriorated because of tree invasion in grasslands and shrubbery or because of stagnation of shrub growth.

Range improvement should be balanced with more laissez-faire attitudes. Large-scale brush removal may benefit one species like Elk but may be detrimental to other species like Moose and a variety of songbirds.

Prior to large-scale logging in this century, forests were influenced by fire, disease and insect infestations. Despite this, certain stands made it to the old-growth stage and higher elevation stands in protected sites may have remained largely untouched for thousands of years. Individual trees or groups of trees died out but the newly opened canopy provided opportunities for the establishment of young trees. Several wildlife species like the Pileated Woodpecker evolved with these older stands and their survival is dependent on them. On the other hand, some species like the Lewis' Woodpecker prefer recently burned woodlands and their populations appear to have declined with fire suppression programs. Maintenance of a variety of forest types including burned-over areas and old-growth forest is important to retaining wildlife diversity (Meehan et al 1984).

Significant waterfowl and marsh bird production areas are very local in the Oldman River Region. Currently dry water bodies, if not cultivated, could once again be productive during wet years. Wetland conservation involves maintaining existing water regimes; operating man-made water-bodies with waterfowl, colonial birds and marsh habitats in mind; protecting wetlands, including dry lake beds, from encroachment by non-compatible land uses such as cultivation; and protection of adjacent shoreline and upland vegetation where it still exists.

Perhaps the most significant consideration is to allow natural water flows to enter the wetland basins and augment these where water is removed for other purposes. Drainage, in-filling and cultivation of wetlands are clearly not compatible with wetland maintenance. Moreover, adjacent shorelines and uplands are important to nesting waterfowl and certain land use activities may have to be curtailed at least on a seasonal basis if wetland productivity is to be maintained. Cultivation to the edge of significant wetlands should be discouraged.

Water storage projects may provide additional wetland habitat, however, impacts on existing marsh systems should be assessed. In some cases, valuable habitat for rare shorebirds may be flooded out to produce duck species which may already be common in the area.

Certain colonial nesting birds such as gulls and highly localized species like the Doublecrested Cormorant and American White Pelican are able to nest on man-made lakes provided islands are made available. Water levels during the nesting season cannot flood the islands if nesting is to be successful.

Several birds of prey, including the threatened Ferruginous Hawk, are sensitive to human activities especially during early stages of the nesting season. As in the case of some of the big game species, it may be necessary to curtail certain activities on a seasonal basis to ensure successful nesting and rearing of young. Additionally, maintenance of adjacent uplands in natural cover is necessary in providing an ample supply of prey species.

A variety of grazing regimes in native grasslands is essential to maintaining the full complement of native animals (Wallis 1982). Some uncommon or threatened birds like the McCown's Longspur, Ferruginous Hawk and Burrowing Owl thrive in heavily grazed Mixed Grasslands while others like the Baird's Sparrow and Grasshopper Sparrow require ungrazed or lightly grazed areas (Kantrud and Kologiski 1982). Species in the Mixed Grassland are adapted to a wider variety of grazing intensities than those of the Foothills Grassland. Foothills Grassland birds show a distinct preference for ungrazed and moderately or lightly grazed areas.

Conservation of diverse bird populations in the Foothills Parkland sites will require maintaining the mosaic of grassland, woodland and wetlands which currently exists. Controlled burning or small-scale brush removal may be necessary to retard encroachment of woody vegetation into grasslands. Bird habitats are enhanced by beaver activity and protection of beaver ponds within ESA's serves two important purposes: deep water bodies are maintained, and diverse edge habitats are created at the water's edge, through clearing of adjacent woodlands and by supporting growth of nearby shrublands.

Overwintering areas (hibernacula) for Bull Snakes and Prairie Rattlesnakes are very locally distributed in Alberta and the availability of these sites is a major limiting factor in their life cycles. Excavation of hibernacula, cultivation of adjacent lands and large-scale elimination of snakes will result in the loss of these local populations.

5.3.3 Key Fish Habitats

The management of key fish habitats is more problematical than management of other ESA's. Fish migrate extensively within the drainage system. While certain reaches may be more significant than others, land uses well outside those areas may have profound impacts on them. While direct conservation and protection of spawning habitat may be helpful in the most significant reaches, it is important to promote sound planning management practices throughout the drainage basins. These are essential to the maintenance of fish migration routes and water quality and quantity. Detailed information on current impacts and water management considerations for fish can be found in Longmore and Stenton (1981) and Platts (1978; 1979). The following is a summary of their major findings.

Logging, agriculture and former stripmining activities have resulted in increased runoff and channel erosion in tributary streams throughout the Oldman drainage above Brocket. Elsewhere in the study area, abstraction of water for irrigation has significantly reduced flows and agricultural activities have resulted in a significant deterioration of the water quality. This has greatly reduced fish habitat along some streams. Water quality and quantity are affected by forestry operations, sewage disposal, storm sewer runoff, runoff from agricultural land and feedlots, water abstraction for domestic and agricultural use, stream regulation and water storage, and disruption of streambeds by channelization, diking, seismic line crossings, and construction of bridges and pipelines. Clearcutting watersheds removes protective vegetation from streambanks and enhances spring flooding and channel erosion. Cattle can trample streambanks, making them unstable and susceptible to erosion and also cause local pollution and eutrophication.

Nutrient loading of streams and rivers because of municipal sewage or feedlot waste disposal combined with seasonally low flows can substantially affect water quality. Residues from fertilizers, herbicides, pesticides and a number of other toxins find their way into waterbodies via storm sewers and runoff from agricultural lands and feedlots. While there is little direct action that can be taken in many of these instances, major pollution sources such as feedlots should be located away from watercourses. There is evidence in some areas of nutrient loading exceeding the maximum acceptable levels for adequate protection of fisheries and aquatic life. Monitoring of existing operations would help to more fully determine the extent of any current problems.

Reduced flows from diversion of water for other uses results in higher water temperatures, lower dissolved oxygen levels and a reduced ability of the streams to assimilate waste. Flow augmentation may be necessary to counteract the negative effects. Stabilization of water flows by impoundment structures may increase overall stream productivity but may have adverse effects on riparian habitats if peak floods are controlled (see previous section).

Impoundment structures such as weirs and dams act as barriers to fish movement, thereby reducing the viability of populations which are dependent on a variety of reaches in the drainage basin. The potential impact of any in-stream barrier requires careful consideration. Fish often migrate long distances to spawn in headwater streams. Improperly designed weirs, road crossings, or man-made channel constrictions in small tributary streams may have significant impacts on important downstream fisheries. Design of fish passage facilities into these structures can significantly reduce impacts.

Significant spawning habitats must be protected from major inputs of silt which can cause the loss of viability in developing eggs. Trout and some of the rarer fish like Silvery Minnows are particularly vulnerable to siltation. Land use and construction practices adjacent to spawning streams should be carefully considered. Maintaining a buffer zone of natural vegetation along streambanks is helpful in controlling runoff problems. Fencing streambanks from cattle use can significantly increase stream productivity. Sewer outfalls and other direct input sources of toxins or effluent should not be located in spawning streams. The deposition of material on the bed or banks of spawning streams should be prohibited.

5.3.4 Other Considerations for Areas of Biological Importance

Specific management guidelines should be drawn up for rare and endangered plant and animal species. Where known, these have been cited in the wildlife and fish management sections and in the area descriptions. The management and monitoring of most rare and endangered plants and animals is still in its infancy. As knowledge increases, management techniques will improve.

Major concerns already identified in the study area include:

- 1. Invasion of moist native grasslands in the Foothills Parkland and Foothills Grassland by non-native species such as timothy and brome may be crowding out rare plant species.
- 2. Stabilization of active blowouts at the Turin Dunes could ultimately eliminate or further reduce populations of rare plants.

- 3. While heavy grazing may be beneficial to several upland Mixed Grassland plants, it may reduce or eliminate populations of rarer plants along stream valleys and wetlands in the Mixed Grassland and generally decrease the plants which are characteristic of Foothills Grassland, Foothills Parkland and Montane regions.
- 4. Large blocks of habitat are generally preferable to small parcels in that native plants and animals are better able to withstand the direct and indirect effects of adjacent land uses over the longer term (Graul 1980).

5.3.5 Significant Geological Sites

All geological sites identified in this study are most significant in their undisturbed state. With the exception of intensive developments such as mining, sand and gravel extraction, and flooding by water storage projects, most current land uses are compatible with maintenance of geological features. Some significant glacial erratics have been lost due to agricultural development and highway construction (Stalker n.d.). Recreational users sometimes vandalize features but these instances are relatively limited in scope.

5.3.6 Areas with Major Physical Constraints

Extreme care should be taken when considering developments in areas which have major physical constraints:

- 1. floodplains
- 2. steep and unstable slopes
- 3. permanent wetlands
- 4. aeolian deposits
- 5. artesian flow areas

Several floods in this region have had major impacts (Warner 1973). Particularly hard hit have been the Oldman River, Castle River, Belly River, Waterton River, St. Mary River, Drywood Creek, Lee Creek and Milk River.

In addition to the usual cautions related to siting permanent structures in floodplains, planners should be aware that the alluvial gravels found along most stream valleys act locally as major aquifers (D. Borneuf, Alberta Research Council, personal communication). Even though they may be situated well-back from the modern floodplain, septic tanks and other sources of pollution such as feedlots situated on these areas can contaminate large areas of precious groundwater supplies in a short period of time.

The slopes identified on the maps are both steep and unstable with active slumping occurring in many areas. It should be noted that because of the map scales, it was impossible to delineate some minor areas on the maps. Developments should be sited well-back from these slopes. Additional moisture from irrigation amplifies any problems which may exist under natural conditions and this should be taken into account when locating permanent structures.


Aeolian deposits are very susceptible to erosion should the natural cover be removed. In addition, improperly constructed irrigation canals in aeolian areas can create salinization problems by allowing salts to be carried further during spring runoff. One of the best management strategies for these areas is to leave them in native rangeland.

Areas of artesian flow pose several constraints for construction and excavation, especially where these occur in low-lying areas. Water well drilling in such areas tends to be ineffective and extremely costly.

Groundwater is a precious resource in the arid plains. Improperly cased wells drilled into Milk River Formation sandstone have caused leekage into other formations with a resulting drop in water levels and increase in salinity. Some wells which used to be flowing at the surface are now almost 100 m below ground (Meyboom 1960; D. Borneuf, personal communication).

Most upland areas are important to local groundwater flows as they serve as groundwater recharge sites. Summerfallowing and cultivation of upland sites can lead to salinization of soils at lower elevations. Disposal or placement of toxic materials and wastes in regionally significant recharge areas like uplands in the Sweetgrass Hills, Milk River Ridge and the Foothills could result in contamination of large areas of precious groundwater supplies. Researchers at the Alberta Research Council provide excellent advice with respect to precious groundwater supplies.

6.0 DATA GAPS



6.0 DATA GAPS


The most well-studied resources are the hydrological (Cherry et al 1972) and geological features, although significant paleontological resources probably still remain undiscovered.


The most conspicuously lacking information is with respect to the site specific distribution of rare plants and animals. While the critical habitats for some species such as birds of prey are reasonably well-documented, only patchy research has been undertaken on smaller mammals, songbirds, reptiles, amphibians, non-sport fish, invertebrates, and plants.

We are, however, confident that all rare species known for the study area are represented in habitats which have been incorporated into Environmentally Significant Areas (ESA's) for other reasons. While minor areas of rare plant and animal habitats may still not be defined, the most significant concentrations of rare plants and animals should be accounted for by this study. The details of rare plant and animal distribution within most of the ESA's are not known. Although areas of potential habitat could be extracted from existing data, further field studies are required to accurately define the specific distribution of rare plants and animals.

Considerably more work is needed at regional, provincial and national levels to assess the significance of sites for lower plants and animals.

않았다. 이 가지 않는 것 같아.





7.0 FUTURE RESEARCH


More detailed studies should be undertaken in areas which are considered a priority either because of their high significance levels or because of planned developments. Suggestions for the type of information to be gathered and the level of detail are provided in the Environmentally Significant Area Checksheet which follows. A map of each site showing the principal biological and landform features should also be prepared.


Further research into the interactions of groundwater and surface water bodies such as lakes and smaller wetlands would contribute greatly to the management of significant water bodies.

An ongoing program of data acquisition and storage will build upon the basic information provided by this study. The cooperation of the Oldman River Regional Planning Commission, agencies at all levels of government, landowners, researchers and naturalists would greatly enhance the type and amount of information collected. Initial studies should be directed to further identification of sites of rare, threatened or endangered plants and animals. Integration with other studies such as the Alberta Bird Atlas project would also be helpful.

. 그렇는 말을 잘 들었다. 나라 가지 않는 것이 같아요.

8.0 REFERENCES





8.0 REFERENCES

Alden, W., Physiography and Glacial Geology of Eastern Montana and Adjacent Areas, United States Geological Survey Professional Paper 174, 1932.

Allen, L., Ross Lake - Preliminary Species List, June 22-23, 1983, unpublished file material, 1983.

Barendregt, R., The McNeil Erratics Train, unpublished manuscript, no date.

- Barendregt, R., The Physical Setting of the Southern Alberta Landscape, unpublished manuscript, University of Lethbridge, Lethbridge, no date.
- Bardendregt, R., Correlation of Quaternary Chronologies, in "Proceedings of a Symposium on Correlation of Quaternary Chronologies, Toronto, May, 1983, Geo Books, Norwich, England, 1983.

Beaty, C., The Landscapes of southern Alberta, University of Lethbridge, Lethbridge, 1975.

- Boldt, C., D. Uresk and K. Severson, Riparian Woodlands in Jeopardy on Northern High Plains, in "Proceedings of the National Symposium on Strategies for Protection and Management of Floodplain Wetlands and other Riparian Ecosystems, Callaway Gardens, Atlanta, Georgia", 1978.
- Borneuf, D., Hydrogeology of the Foremost Area, Alberta, Report 74-4, Alberta Research Council, Edmonton, 1976.
- Bradley, C., Management Issues in Ecological Reserves and Natural Areas, five discussion papers, unpublished manuscript, 1984.
- Bradley, C. and D. Smith, Plains Cottonwood Recruitment and Survival on a Prairie Meandering River Floodplain, Milk River, Southern Alberta and Northern Montana, Canadian Journal of Botany 64: 1433-1442, 1986.
- Butler, J., Challenges and Changing Perspectives in the Management of Fish and Wildlife Resources, Agriculture and Forestry Bulletin 6 (3): 10-13, 1983.
- Calgary Regional Planning Commission, Environmentally Significant Areas of the Calgary Region, prepared by R. Lamoureux & Associates Ltd., Calgary, Alberta, 1983.
- Campbell, T., Writing-on-Stone Provincial Park Biophysical Resource Overview and Analysis, Alberta Recreation and Parks, Edmonton, 1981.
- Cherry, J., R. Everdingen, W. Meneley and J. Toth, Hydrogeology of the Rocky Mountains and Interior Plains, Excursion 26, XXIV International Geologic Congress, Montreal, 1972.
- Christiansen, E., Glacial Spillways in the Prairies, Parks Canada Contract 77-2, Indian and Northern Affairs, Ottawa, 1977.
- Clark, J., An Update of Management Strategies of Colonial Nesters in the Southern Region (White Pelican, Double-crested Cormorant and Great Blue Heron), Alberta Fish and Wildlife, Lethbridge, 1982.
- Clark, J., Sharp-tailed Grouse Dancing Ground Investigations (southern region, 1984), Alberta Fish and Wildlife, Lethbridge, 1984.
- Clayton, T. and G. Ash, A Fisheries Overview Study of the Milk River Basin, prepared for Alberta Environment by R.L. and L. Environmental Services, Edmonton, 1980.

Cottonwood Consultants, A Biophysical Systems Overview for Ecological Reserves Planning in Alberta, Alberta Recreation and Parks, Edmonton, 1983.

Coupland, R., Ecology of Mixed Prairie in Canada, Ecological Monographs 20: 271-315, 1950.

- Coupland, R., A Theme Study of Natural Grassland in Western Canada, National and Historic Parks Branch Contracts 72-5 and 72-91, Indian and Northern Affairs, Ottawa, 1973.
- Crack, S. and B. Danielson, An Ecological Survey of Beauvais Lake Provincial Park, Alberta Parks Planning, Edmonton, 1974.
- Crack, S. and B. Danielson, An Ecological Survey of Police Outpost Provincial Park, Alberta Parks Planning, Edmonton, 1974.
- Dawson, G. and R. McConnell, Glacial Deposits of Southwestern Alberta in the Vicinity of the Rocky Mountains, Bulletin of the Geological Society of America 7: 31-66, 1895.
- de Vries, B., Iris missouriensis in Southwestern Alberta and in Central and Northern British Columbia, Canadian Field Naturalist 80: 158-160, 1966.
- Douglas, R., Callum Creek, Langford Creek, and Gap Map Areas, Alberta, Geological Survey of Canada Memoir 402, 1950.
- Ducks Unlimited, Waterfowl Habit Program, Emphasizing Key Wetlands in Alberta, joint proposal by Ducks Unlimited (Canada) and Alberta Fish and Wildlife Division, no date.
- Eagles, P., The Planning and Management of Environmentally Sensitive Areas, Longman, London and New York, 1984.
- Fox, R., <u>Picopsis pattersoni</u> n. gen. and sp., An Unusual Therian from the Upper Cretaceous of Alberta, and the Classification of Primitive Tribosphenic Mammals, Canadian Journal of Earth Sciences 17: 1489-1498, 1980.
- Fox, R., A Primitive "Obtuse-Angled" Symmetrodont (Mammalia) from the Upper Cretaceous of Alberta, Canada, Canadian Journal of Earth Sciences 21: 1204-1207, 1984.
- Gjersing, F., Effects of Grazing on Riparian Zones in Northcentral Montana, Montana Fish, Wildlife and Parks, Havre, Montana, no date.
- Govett, G. and P. Byrne, Industrial Minerals of Alberta, Preliminary Report 58-2, Research Council of Alberta, Edmonton, 1958.
- Graul, W., Grassland Management Practices and Bird Communities, pages 38-47 in "Management of Western Forests and Grasslands for Nongame Birds", USDA Forest Service General Technical Report INT-86, Ogden, Utah, 1980.
- Hage, C., Geology Beaver Mines, Geological Survey of Canada Map 739A, 1943.

Hage, C., Geology - Cowley, Geological Survey of Canada Map 816A, 1945.

Harrison, J., Evolution of a Landscape: the Quaternary Period in Waterton Lakes National Park, Geological Survey of Canada Miscellaneous Report 26, 1976.

Horberg, L., Quaternary Volcanic Ash in Southern Alberta, Canada, Science 115: 140-141, 1951.

- Horberg, L., Pleistocene Drift Sheets in the Lethbridge Region, Alberta, Canada, Journal of Geology 60 (4): 303-330, 1952.
- Horberg, L., Rocky Mountain and Continental Pleistocene Deposits in the Waterton Region, Alberta, Canada, Bulletin of the Geological Society of America 65: 1093-1150.

Horberg, L. and R. Robie, Postglacial Volcanic Ash in the Rocky Mountain Piedmont, Montana and Alberta, Bulletin of the Geological Society of America 66: 949-956, 1955.

Irish, E., Geology - Foremost, Geological Survey of Canada Map 22-1967, 1967.

Irish, E., Geology - Gleichen, Geological Survey of Canada Map 19-1967, 1967a.

Irish, E., Geology - Lethbridge, Geological Survey of Canada Map 20-1967, 1967b.

- Johnson, R., C. Ziebell, D. Patton, P. Flolliott and R. Hamre (technical coordinators), 1985, Proceedings of the first North American Riparian Conference, April, 1985, Tucson, Arizona, USDA Forest Service General Technical Report RM-120, Fort Collins, Colorado.
- Kantrud, H. and R. Kologiski, Effects of Soils and Grazing on Breeding Birds of Uncultivated Upland Grasslands of the Northern Great Plains, US Department of the Interior Fish and Wildlife Service Wildlife Research Report 15, Washington, DC, 1982.
- Karlstrom, Pre-Wisconsin Paleosols on Mokowan Butte, in "CANQUA Symposium on the Paleoenvironmental Reconstruction of the late Wisconsin Deglaciation and the Holocene, August, 1985, Lethbridge, Canadian Quaternary Association, Lethbridge, 1985.
- Kuchar, P., Habitat Types of Waterton Lakes National Park, Contract WR54-72, National and Historic Parks Branch, Indian Affairs and Northern Development, Ottawa, 1973.
- Kuijt, J. and G. Michener, First Record of Bitterroot, <u>Lewisia</u> rediviva in Alberta, Canadian Field-Naturalist 99 (2): 264-266, 1985.
- Kuijt, J. and J. Trofymow, Range Extensions of Two Rare Alberta Shrubs, Blue Jay 33 (2): 96-98, 1975.
- Kusler, J., Model Riparian Habitat Protection Statute, Pages 515-521 in "Proceeding of the First North American Riparian Conference, April, 1985, Tucson, Arizona", USDA Forest Service General Technical Report RM-120, Fort Collins, Colorado, 1985.
- Langston, W., The Ceratopsian Dinosaurs and Associated Lower Vertebrates from the St. Mary River Formation at Scabby Butte, Southern Alberta, Canadian Journal of Earth Sciences 12: 1576-1608.
- Longmore, L. and C. Stenton, The Fish and Fisheries of the South Saskatchewan River Basin, Planning Division, Alberta Environment, Edmonton, 1981.
- Lynch, D., Ecology of the Aspen Groveland in Glacier County, Montana, Ecological Monographs 25 (4): 321-344, 1955.

McAllister, D., Rare or Endangered Canadian Fishes, Canadian Field-Naturalist 84: 5-8, 1970.

- McCulley, K., An Inventory of Islands in the Oldman River from Fort Macleod to the Grand Forks, Alberta Fish and Wildlife, Lethbridge, 1983.
- Meehan, W., T. Merrell, and T. Hanley (editors), Fish and Wildlife Relationships in Old-growth Forests -- Proceedings of a Symposium Sponsored by American Institute of Fishery Research Biologists, the Wildlife Society, and Alaska Council on Science and Technology, Juneau, Alaska, April, 1982, American Institute of Fishery Research Biologists, Morehead City, North Carolina, 1984.
- Meyboom, P., Geology and Groundwater Resources of the Milk River Sandstone in Southern Alberta, Memoir 2, Alberta Research Council, Edmonton, 1960.
- Moss, E., The Prairie and Associated Vegetation of Southwestern Alberta, Canadian Journal of Research C 22: 11-31, 1944.

- Moss, E., Flora of Alberta, second edition, revised by J. Packer, University of Toronto Press, Toronto, 1983.
- Moss, E. and J. Campbell, The Fescue Grassland of Alberta, Canadian Journal of Research C 25: 209-227, 1947.
- Ozoray, G. and A. Lytviak, Hydrogeology of the Gleichen Area, Alberta, Report 74-9, Alberta Research Council, Edmonton, 1974.
- Packer, J. and C. Bradley, A Checklist of the Rare Vascular Plants in Alberta, Provincial Museum of Alberta Natural History Occasional Paper 5, Alberta Culture, Edmonton, 1984.
- Paetz, M. and J. Nelson, The Fishes of Alberta, Queen's Printer, Edmonton, 1970.
- Pinel, H. and N. Kondla, Skippers and Butterflies of the Police Coulee Area, Alberta, Blue Jay 43 (4): 213-223, 1985.
- Platts, W., Livestock Interactions with Fish and their Environments, California-Nevada Wildlife Transactions 1978, pages 92-96, 1978.
- Platts, W., Livestock Grazing and Riparian/Stream Ecosystems An Overview, pages 39-45 in "Proceedings, Forum -- Grazing and Riparian/Stream Ecosystems", Trout Unlimited, 1979.
- Power, T., Economic Valuation of the Natural Environment: Profaning the Sacred?, pages 37-44 in "Economy and Ecology - the Economics of Environmental Protection", a Symposium Sponsored by the Canadian Society of Professional Biologists, February, 1985, Edmonton, Canadian Society of Professional Biologists, Edmonton, 1985.
- Russell, L. and R. Landes, Geology of the Southern Alberta Plains, Geological Survey of Canada Memoir 221, 1940.
- Rutter, N. and E. Christiansen, Quaternary Geology and Geomorphology between Winnipeg and the Rocky Mountains, Excursion C-22, XXIV International Geologic Congress, Montreal, 1972.
- Severson, K. and C. Boldt, Cattle, Wildlife and Riparian Habitats, pages 91-102 in "Management and Use of Northern Plains Rangeland", Regional Rangeland Symposium, Bismarck, North Dakota, February, 1978, North Dakota State University, Dickinson, 1978.
- Shandruk, L., A Survey of Trumpeter Swam Breeding Habitats in Alberta, Saskatchewan and Northeastern British Columbia, Canadian Wildlife Service, Edmonton, 1986.
- Shaw, R., A Taxonomic and Ecologic Study of the Riverbottom Forest on St. Mary River, Lee Creek and Belly River in Southwestern Alberta, Canada, Great Basin Naturalist 36 (3): 243-271, 1976.
- Shawa, M., Guidebook to Selected Sedimentary Environments in Southwestern Alberta, Canada, Canadian Society of Professional Geologists Field Conference, 1975, Canadian Society of Professional Geologists, Calgary, 1975.
- Shetson, Sand and Gravel Resources of the Lethbridge Area, Earth Sciences Report 81-4, Alberta Research Council, Edmonton, 1980.
- Smith, R. and L. Flake, The Effects of Grazing on Forest Regeneration Along a Prairie River, Prairie Naturalist 1981: 41-44, 1981.
- Stalker, A., The Big Rock, pages 9-11 in collection of papers for Geography 3710, University of Lethbridge, no date.

Stalker, A., Surficial Geology - High River, Geological Survey of Canada Map 14-1957, 1955.

Stalker, A., Some Features of the Surficial Geology of the Fort Macleod Region of Alberta, pages 52-71 in "Guide Book, Seventh Annual Field Conference", Alberta Society of Petroleum Geologists, Calgary, 1957.

Stalker, A., Surficial Geology - Fort Macleod, Geological Survey of Canada Map 21-1958, 1958.

Stalker, A., Surficial Geology - Lethbridge, Geological Survey of Canada Map 41-1962, 1961.

Stalker, A., Surficial Geology - Fernie, Geological Survey of Canada Map 31-1961, 1962.

Stalker, A., Quaternary Stratigraphy in Alberta, Geological Survey of Canada Paper 62-34, 1963.

- Stalker, A., Surficial Geology Bassano, Geological Survey of Canada Map 5-1965, 1965.
- Stalker, A., Megablocks, or the Enormous Erratics of the Albertan Prairies, pages 185-188 in "Report of Activities, Part C", Geological Survey of Canada Paper 76-1C, 1976.

Stewart, J., Geology - Bassano, Geological Survey of Canada Map 741A, 1941.

- Tokarsky, O., Hydrogeology of the Lethbridge-Fernie Area, Alberta, Report 74-1, Alberta Research Council, Edmonton, 1974.
- Trout Unlimited, Untitled Map Showing Major Trout Stream Potential in South Portion of I.D. 6, Trout Unlimited, Calgary, 1984.

Tubbs, A., Riparian Bird Communities of the Great Plains, in "Workshop Proceedings -- Management of Western Forests for Nongame Birds", February, 1980, Salt Lake City, USDA Forest Service General Technical Report INT-86, Ogden, Utah, 1980.

Vermeer, K., Great Blue Heron Colonies in Alberta, Canadian Field-Naturalist 83: 237-242, 1969.

Vermeer, K., Great Blue Heron and Double-crested Cormorant Colonies in Alberta, Canadian Field-Naturalist 87: 427-432, 1973.

Wallis, C., Preliminary Lists of the Rare Flora and Fauna of Alberta, unpublished manuscript, 1977.


- Wallis, C., Montane, Foothills Parkland and Southwest Rivers, Natural Landscapes Survey, 1978-79, Alberta Recreational and Parks, Edmonton, 1980.
- Wallis, C., An Overview of the Mixed Grasslands of North America, pages 195-208 in "Grassland Ecology and Classification Symposium Proceedings", May, 1983, Kamloops, British Columbia Ministry of Forests, Victoria, BC, 1982.
- Wallis, C., Wilderness and Economics, unpublished manuscript, 1983.
- Wallis, C., The Extravagance of Wilderness Whose Values, Whose Dollars and Sense?, pages 45-51 in "Economy and Ecology the Economics of Environmental Protection", a Symposium sponsored by the Canadian Society of Professional Biologists, February, 1985, Edmonton, Canadian Society of Professional Biologists, Edmonton, 1985.
- Wallis, C., Rare Vascular Plants of the Canadian Shield, Boreal Forest, Aspen Parkland and Grassland Natural Regions, Alberta, Alberta Forestry, Lands and Wildlife, Edmonton, 1986.
- Wallis, C., Critical, Threatened and Endangered Habitat, in "Proceedings of Workshops on Endangered Species and Habitats in the Prairie Provinces", January, 1986, Edmonton (in press), 1987.


- Warner, L., Flood of June 1964 in the Oldman and Milk River Basins, Alberta, Inland Waters Directorate Technical Bulletin 73, Environment Canada, Ottawa, 1973.
- Weerasinghe, A., Significant Fossil Sites of Canada, National Parks Branch Contract 87-187, Indian and Northern Affairs, Ottawa, 1979.
- Wershler, C., South Writing-on-Stone Natural History Inventory, Alberta Recreation and Parks, Edmonton, 1976.
- Wershler, C., Preliminary Lists of Rare and Endangered Wildlife in Alberta, unpublished manuscript, 1985.
- Westgate, J., Surficial Geology of the Foremost-Cypress Hills Area, Alberta, Bulletin 22, Research Council of Alberta, Edmonton, 1968.
- Williams, M. and W. Dyer, Geology of Southern Alberta and Southwestern Saskatchewan, Geological Survey of Canada Memoir 163, 1930.

Wildlife Habitat Canada, The Status of Wildlife Habitat in Canada, Ottawa, 1986.

- Willock, T., New Alberta Records of the Silvery and Brassy Minnows, Stonecat and Sauger, with a Preliminary List of Fishes of the Milk River in Alberta, Canadian Field-Naturalist 82: 18-23, 1968.
- Woerns, N., Beauvais Lake Provincial Park Resource Management Plan, Alberta Parks, Edmonton, 1978.

9.0 ENVIRONMENTALLY SIGNIFICANT AREA CHECKSHEETS





9.0 ENVIRONMENTALLY SIGNIFICANT AREA CHECKSHEETS

Results of the inventory of Environmentally Significant Areas in the Municipal District of Cardston are presented on the following checksheets.

Preceding the detailed checksheets is an overview of the Environmentally Significant Areas arranged by level of significance (regional, provincial, national or international). Included in this summary are brief outlines of the major features for each Environmentally Significant Area.

The more detailed Environmentally Significant Area checksheets are arranged in alphabetical order. A map and photograph accompany each ESA description along with details of the site location, major features, other biophysical features, level of significance, criteria for significance rating, major management considerations, and pertinent references.

OVERVIEW OF ENVIRONMENTALLY SIGNIFICANT AREAS M.D. OF CARDSTON

REGIONALLY SIGNIFICANT SITES

Site Name	Major Features
BEAZER RIDGES	Sandstone Ridges with Foothills Grassland Uncommon Plants Picturesque Rock Formations
BIRDSEYE BUTTE	Diverse Foothills Parkland and Wetlands Variety of Breeding Birds
BOUNDARY CREEK SPRINGS	Calcareous Spring Seepage Area Uncommon Plants Diverse Breeding Birds Rare Birds
CARWAY	Extensive Foothills Grassland and Moist Meadows Key Deer Habitat Volcanic Ash Deposits
COCHRANE LAKE	Major Waterfowl Production and Staging Area
DEL BONITA SLOUGHS	Productive Wetlands for Waterfowl and Shorebirds
JENSEN RESERVOIR	Staging Area for Waterfowl
KIMBALL WETLANDS	Major Waterfowl Staging and Production Area
LEE CREEK	Key Deer Habitat
LOWER WATERTON RIVER	Diverse Riparian Habitats Excellent Bedrock Exposures
LUMPY BUTTE	Productive Wetlands
MILK RIVER RIDGE - RAVINES	Diverse Coulee Shrubbery and Grassland Diverse Breeding Birds Key Deer Habitat

NORTH FORK MILK RIVER B

PALMER RANCH

PILLING LAKE WETLANDS PINEPOUND CREEK

POTHOLE CREEK

ST. MARY RESERVOIR

SHANKS LAKE

TWIN RIVER HIGHLAND

UPPER BELLY RIVER

UPPER WATERTON RIVER

BIRDSEYE BUTTE POND

GLENWOODVILLE ERRATIC

LOWER ST. MARY RIVER

Extensive Grassland and River Valley Key Antelope Habitat Glacial Spillway Glacial Erratics Rare Fish

Extensive Foothills Parkland Willow Productive Wetlands Rare Plants Drumlin Fields and Eskers Massive Rock Outcrops

Waterfowl Staging and Production Area

Diverse Stream Valley Habitats Volcanic Ash Deposits

Diverse Valley Habitats Nesting Ferruginous Hawks Key Deer Habitat

Waterfowl Staging and Production Area Double-crested Cormorant Colony

Waterfowl Production and Staging Area Eared Grebe Colony

Extensive Native Grasslands Productive Wetlands

Riparian Habitats Diverse Breeding Birds Fossil Oyster Beds Great Blue Heronry

Riparian Habitats Large Rock Outcrops

PROVINCIALLY SIGNIFICANT SITES

Site Name

Major Features

Trumpeter Swan Nesting Area

Large Glacial Erratic Rock

Nesting Ponds for Trumpeter Swans

Key Deer Habitat Massive Rock Outcrops with Abundant Fossils Saline Oxbow Lake Reverse Fault

Extensive Foothills Grasslands Productive Wetlands Key Antelope Habitat

MILK RIVER RIDGE - NORTHEAST

LEE CREEK PONDS

NORTH FORK MILK RIVER A

Moderate Density of Nesting Birds of Prey Rare Fish Several Rare Plants Spillway Channel

TWIN RIVER ASH TWIN RIVER VALLEY

UPPER ST. MARY RIVER

Thick Deposit of Mazama Ash

Incised River Valleys and Upland Grasslands High Numbers of Nesting Birds of Prey Key Antelope Habitat Several Rare Plants Rare Fish Glacial Erratics

River Valley with Numerous Sandstone Outcrops

Extensive Riparian Habitat Diverse Breeding Birds Ungrazed Woodland Rare Plants Key Deer Habitat Great Blue Heron Colony Impressive Canyon and Rock Outcrops Pleistocene Geological Deposits Rare Fish

NATIONALLY OR INTERNATIONALLY SIGNIFICANT SITES

Site Name **Major Features** CARWAY IRIS Several Stands of Western Blue Flag Plants LOWER BELLY RIVER Productive Riparian Habitats **Diversity of Breeding Birds** Great Blue Heron Colony Key Deer Habitat MILK RIVER RIDGE Extensive Foothills Grassland - NORTHWEST Lightly Grazed Wetland and Upland Habitats Major Waterfowl Production and Staging Areas Key Deer Habitat Numerous Sharp-tailed Grouse Dancing Grounds Key Antelope Habitat Nesting Birds of Prev **Glacial Erratics** MILK RIVER RIDGE Unglaciated Plateau - UNGLACIATED Numerous Rare or Disjunct Plants **Disjunct Butterfly Populations** MOKOWAN BUTTE Diverse, Lush Montane Woodland and Meadows Rare Plants Pre-Wisconsin Paleosols Remnant of Flaxville Plain

PAINE BEAVERDAM

Extensive Foothills Parkland Numerous Rare or Uncommon Plants Diverse Breeding Birds Eskers

POLICE OUTPOST

Numerous Rare Plants Productive Marshes Ungrazed Foothills Parkland Diverse Breeding Birds

ROSS LAKE UNGLACIATED

Unglaciated Plateau Numerous Rare or Disjunct Plants Disjunct Butterfly Populations Rare Birds Lightly Grazed Grassland

ST. MARY TYPE SECTION

Type Geological Section

ENVIRONMENTALLY SIGNIFICANT AREA CHECKSHEETS (Format)

Name: Short name which readily identifies the site.

- **Location:** Describe the general location, Section, Township, Range, Meridian, or UTM coordinates Map the area on 1:50,000 map or aerial photograph.
- **Significant Features:** Only those features which are significant should be described here; generaly biophysical descriptions should be provided in an overview report and major biophysical units should be outlined on maps. Significant features to be described include:
 - Wildlife (Rare Mammals, Birds, Reptiles, Amphibians, Fish, Invertebrates)
 - Wildlife Habitats (diverse or productive areas)

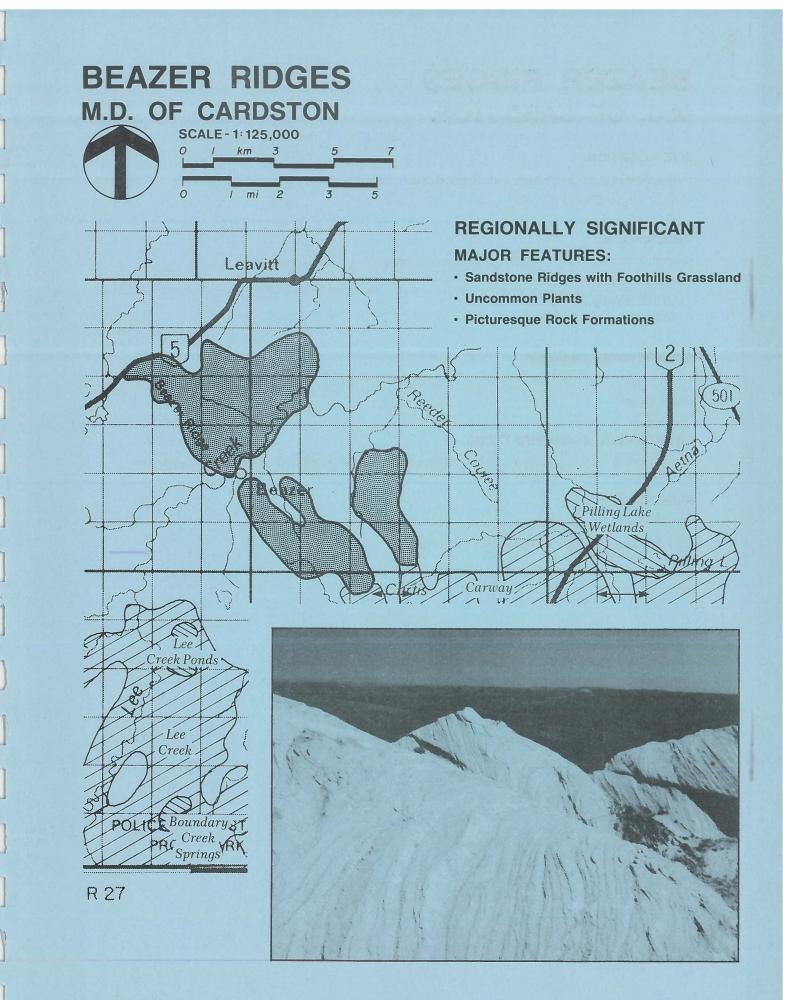
Rare Plants

- Vegetation (representative or excellent examples of plant communities)
- Landforms and Geological Features (unusual or uncommon types as well as excellent examples of the feature)

Hydrological Features (major springs and seepage areas)

Level of Significance: regional, provincial, national, international (see Section 4.0 of this report)

- **Criteria:** Criteria used in determining significance should be well-defined (see Section 4.0 of this report).
- **Management Considerations:** Describe current land uses and potential impacts of current or proposed land uses and any management strategies which may be useful in maintaining the significant features.
- **References:** Any references which describe biophysical resources in further detail or which provide insight into management or significance of the resources.



BEAZER RIDGES M.D. OF CARDSTON

SITE LOCATION:

- Beazer Ridge, Ockey Ridge and Piney Ridge
- Tp. 2 Rge. 26 and 27 W4

DESCRIPTION:

- · sandstone ridges with foothills grassland, limber pine and moist meadows
- rare and uncommon plants, including blue phlox (<u>Phlox alyssifolia</u>) and tufted hymenopappus (<u>Hymenoppappus filifolius</u>)
- · picturesque rock formations

SIGNIFICANCE: Regional

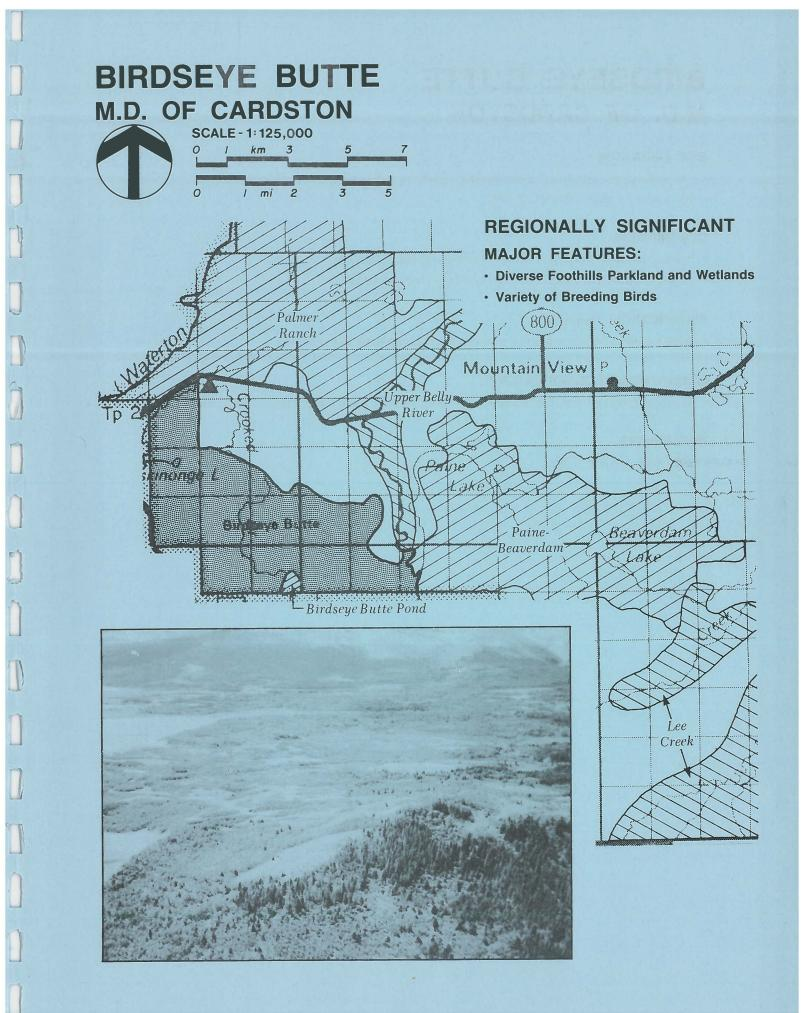
- · these types of ridges are of restricted distribution in the region
- · rare plants

MANAGEMENT CONSIDERATIONS:

· heavy grazing will reduce the suitability of the site for a variety of native foothills grassland plants

REFERENCES:

- 1986 field program notes
- Packer and Bradley (1984) for rare plant status



BIRDSEYE BUTTE M.D. OF CARDSTON

SITE LOCATION:

- just north of the Waterton Lakes National Park boundary west of the Belly River
- Tp. 1 and 2 Rge. 28 and 29 W4

DESCRIPTION:

- · diverse wetland, beaver pond and foothills parkland habitats
- variety of breeding birds, particularly along Crooked Creek

SIGNIFICANCE: Regional

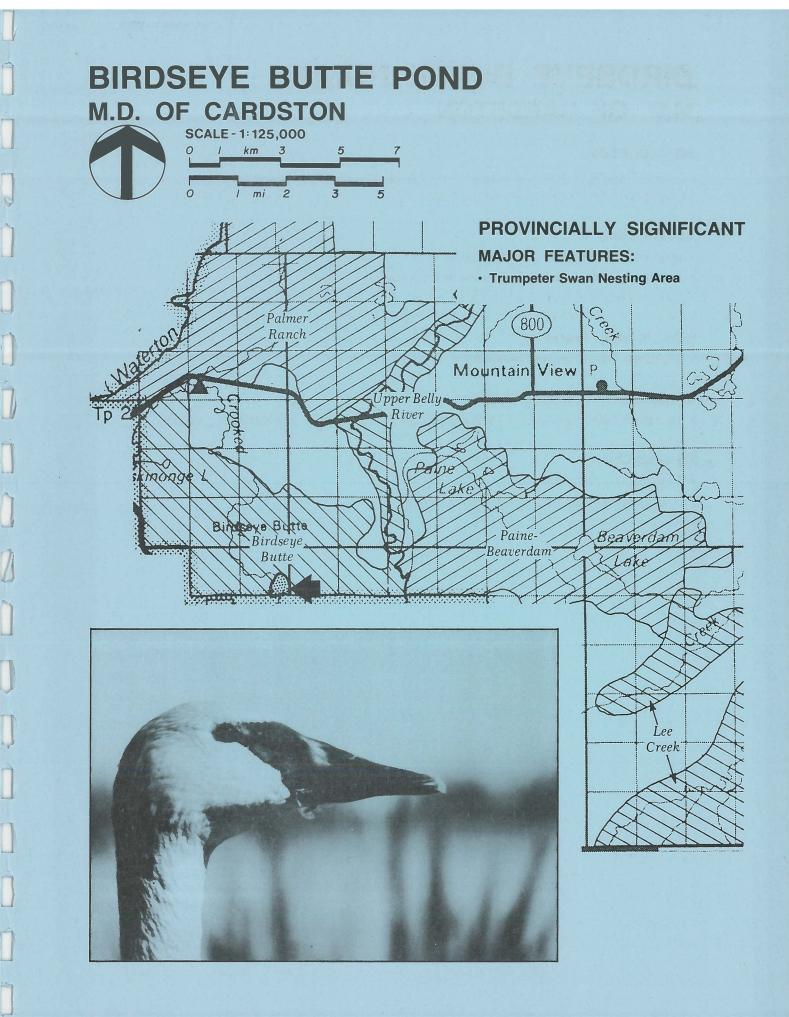
· there are few extensive beaver pond wetland complexes in the region

MANAGEMENT CONSIDERATIONS:

· heavy grazing reduces the suitability of these sites for a variety of native plants and animals

REFERENCES:

• 1986 field program notes



BIRDSEYE BUTTE POND M.D. OF CARDSTON

SITE LOCATION:

- just north of the Waterton Lakes National Park boundary west of the Belly River
- Section 36 Tp. 1 Rge. 29 W4

DESCRIPTION:

- · large pond within foothills parkland habitat
- · used by Trumpeter Swans during the nesting season
- · some waterfowl staging and production

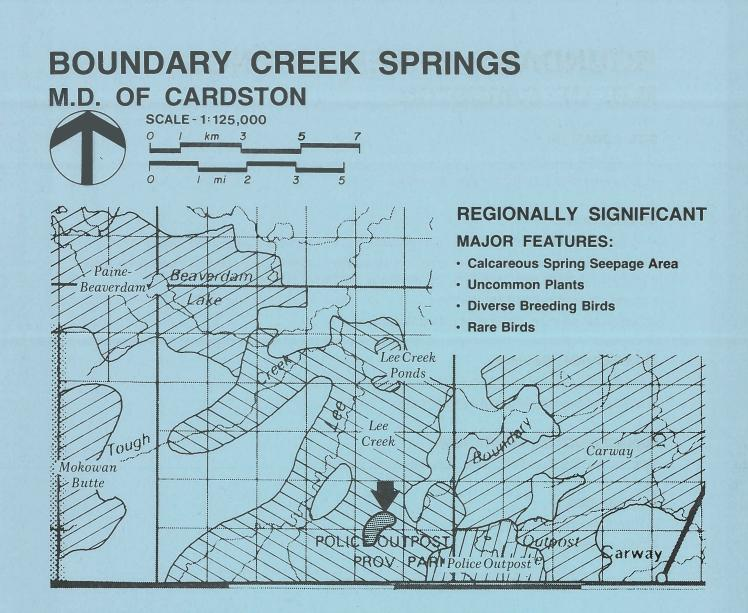
SIGNIFICANCE: Provincial


• Trumpeter Swans are rare in Alberta

MANAGEMENT CONSIDERATIONS:

• Trumpeter Swans are sensitive to human presence during parts of the breeding season

- 1986 field program notes
- Birdseye Butte Ranch (personal communication)





BOUNDARY CREEK SPRINGS M.D. OF CARDSTON

SITE LOCATION:

- 16 km west of Carway
- Sections 1 and 12 Tp. 1 Rge. 27 W4

DESCRIPTION:

- · lightly grazed diverse calcareous spring seepage area and associated creek valley
- numerous calcareous plants including Kalm's lobelia (<u>Lobelia kalmii</u>), common butterwort (<u>Pin-guicula vulgaris</u>), and small-flowered anemone (<u>Anemone parviflora</u>)
- · diverse breeding bird populations
- rare birds including the Black-headed Grosbeak

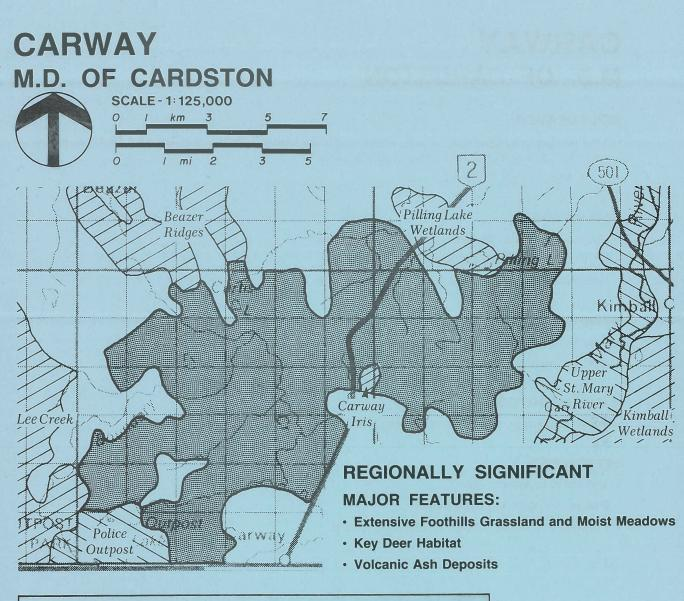
SIGNIFICANCE: Regional

- · many plant species found here are very local in the region
- · springs of this nature are rare in the region

MANAGEMENT CONSIDERATIONS:

· heavy grazing would eliminate many key plant species

- 1986 field program notes
- Wallis (1980 and 1987)





CARWAY M.D. OF CARDSTON

SITE LOCATION:

- area surrounding Boundary Creek between Police Outpost Provincial Park and Pilling Lake, south to Carway along the United States boundary
- Tp. 1 and 2 Rge. 25 and 26 W4

DESCRIPTION:

- · extensive foothills grassland and moist meadows
- · key White-tailed Deer habitat west of Highway 2
- volcanic ash deposits in Section 11 Tp. 1 Rge. 26 W4

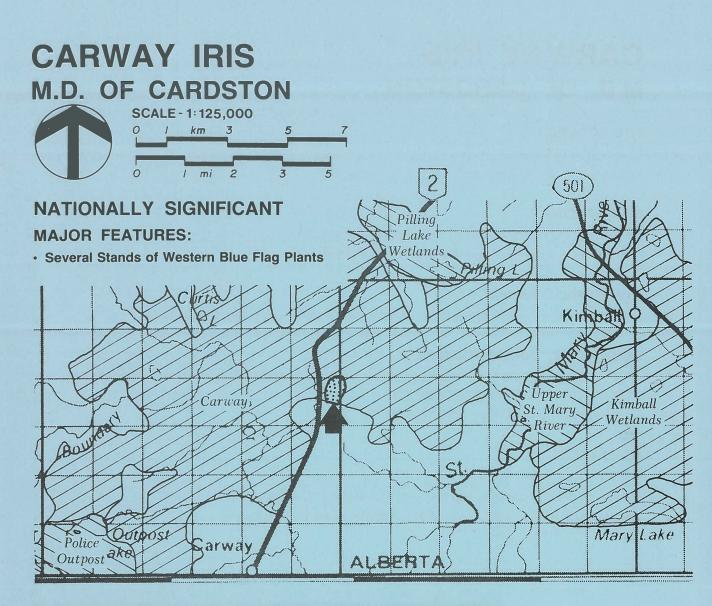
SIGNIFICANCE: Regional


- · very few areas of extensive moist foothills grassland remain in the region
- · high potential for rare plant species

MANAGEMENT CONSIDERATIONS:

· heavy grazing or cultivation would eliminate many native plant species

- 1986 field program notes
- · Fish and Wildlife key area maps
- · Horberg and Robie (1955) for ash descriptions





CARWAY IRIS M.D. OF CARDSTON

SITE LOCATION:

- · 6 km NNE of Carway
- Section 24 Tp. 1 Rge. 26 W4

DESCRIPTION:

- several stands of western blue flag (Iris missouriensis)
- · moist meadows with a high diversity of native plants

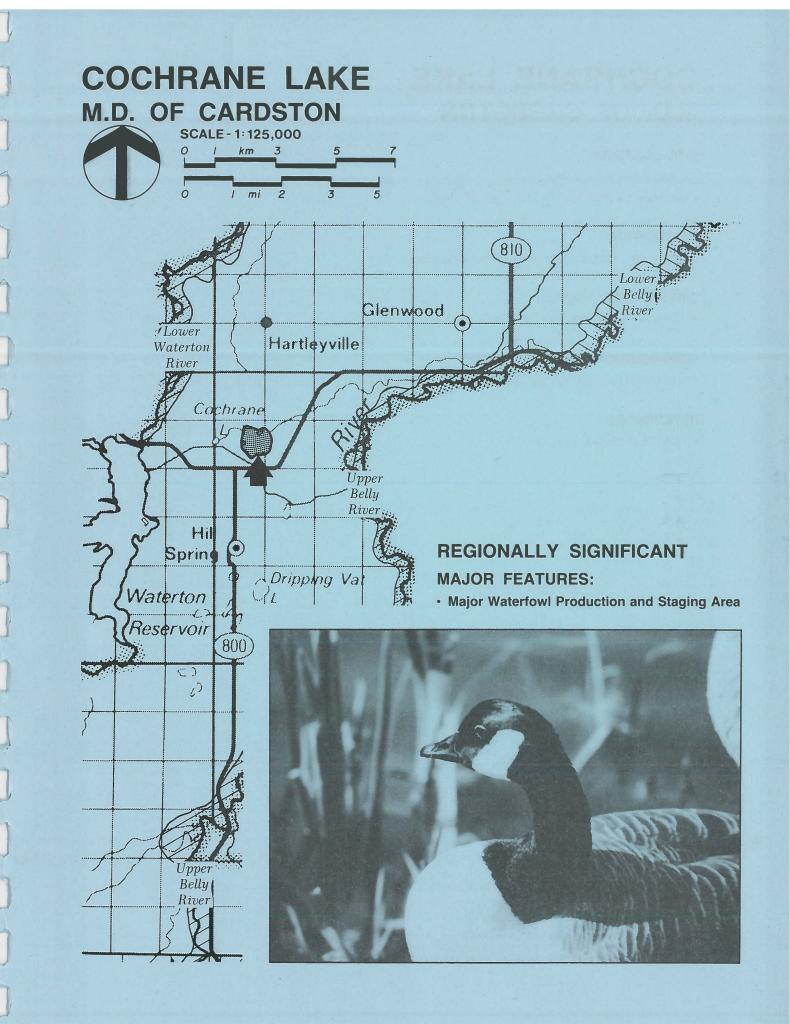
SIGNIFICANCE: National

· the largest of three remaining areas of naturally occurring populations in Canada

MANAGEMENT CONSIDERATIONS:

- light grazing appears to be beneficial to these plants, while heavy grazing may eliminate the plants; fire may simulate grazing effects
- · cultivation eliminates many native plants

- 1986 field program notes
- de Vries (1966) regarding western blue flag status in Canada
- · Packer and Bradley (1984) and Wallis (1986) for rare plant status



COCHRANE LAKE M.D. OF CARDSTON

SITE LOCATION:

- 5 km north of Hillspring
- Sections 29 and 30 Tp. 4 Rge. 27 W4

DESCRIPTION:

• major waterfowl staging area, some production

SIGNIFICANCE: Regional

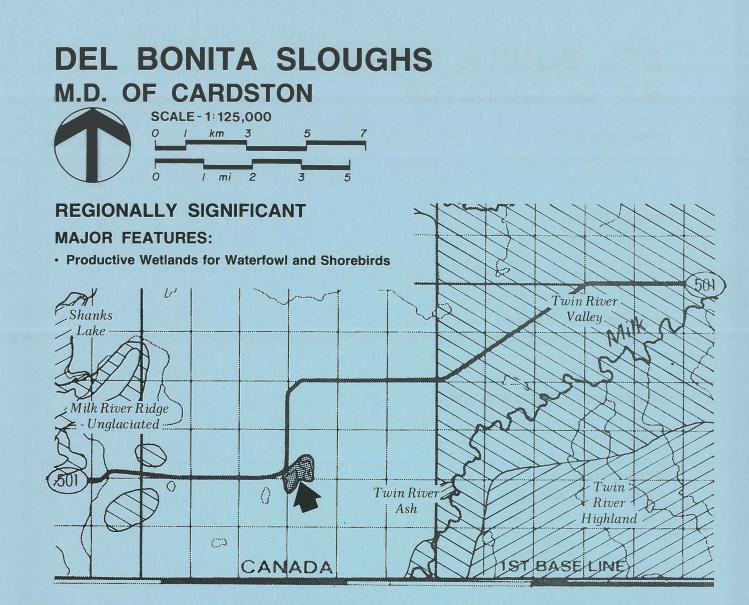
· permanent wetlands are local in the region

MANAGEMENT CONSIDERATIONS:

• maintaining natural habitat around the shoreline will keep the area attractive for waterfowl

REFERENCES:

• 1986 field program notes





DEL BONITA SLOUGHS M.D. OF CARDSTON

SITE LOCATION:

- 16 km east of Del Bonita
- Sections 10 and 15 Tp. 1 Rge. 20 W4

DESCRIPTION:

- slightly alkaline ponds
- waterfowl production areas, including diving ducks
- · some shorebird production and migration

SIGNIFICANCE: Regional

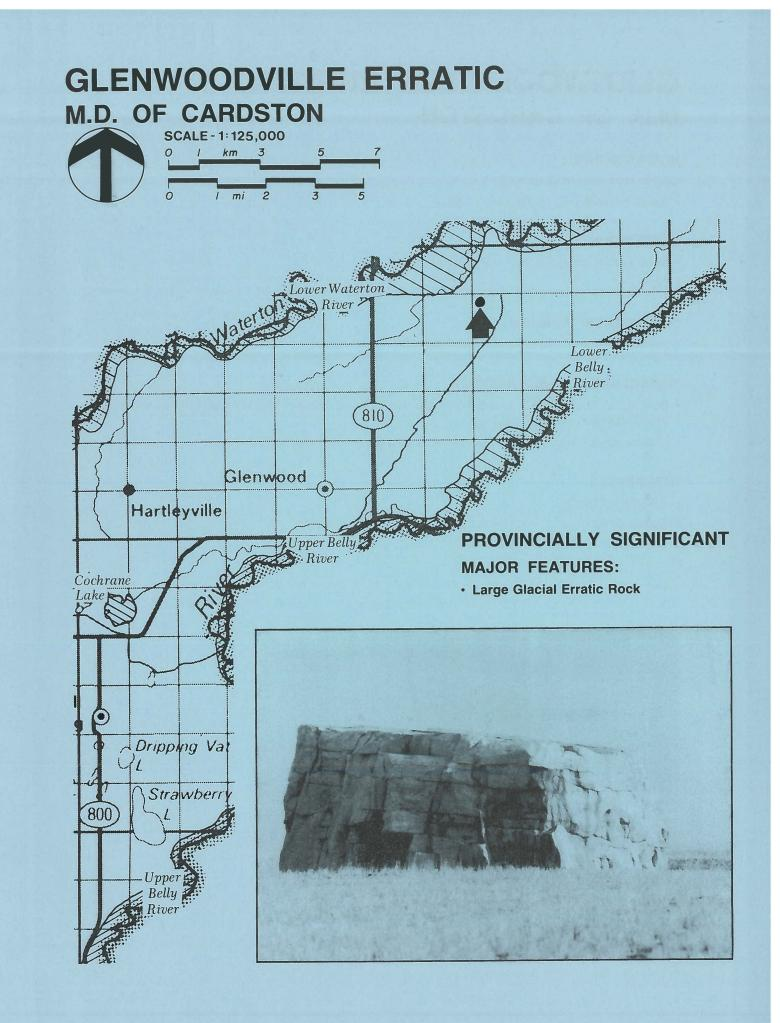
 productive wetlands are local in the region, especially those which support shorebirds and diving ducks

MANAGEMENT CONSIDERATIONS:

 maintaining natural habitat around these wetlands will keep the area attractive for waterfowl and shorebirds

REFERENCES:

• 1986 field program notes



GLENWOODVILLE ERRATIC M.D. OF CARDSTON

SITE LOCATION:

- 6 km northeast of Glenwood
- Section NW28 Tp. 5 Rge. 26 W4

DESCRIPTION:

- large glacial erratic rock, 7 x 9 metres in size
- quartzite

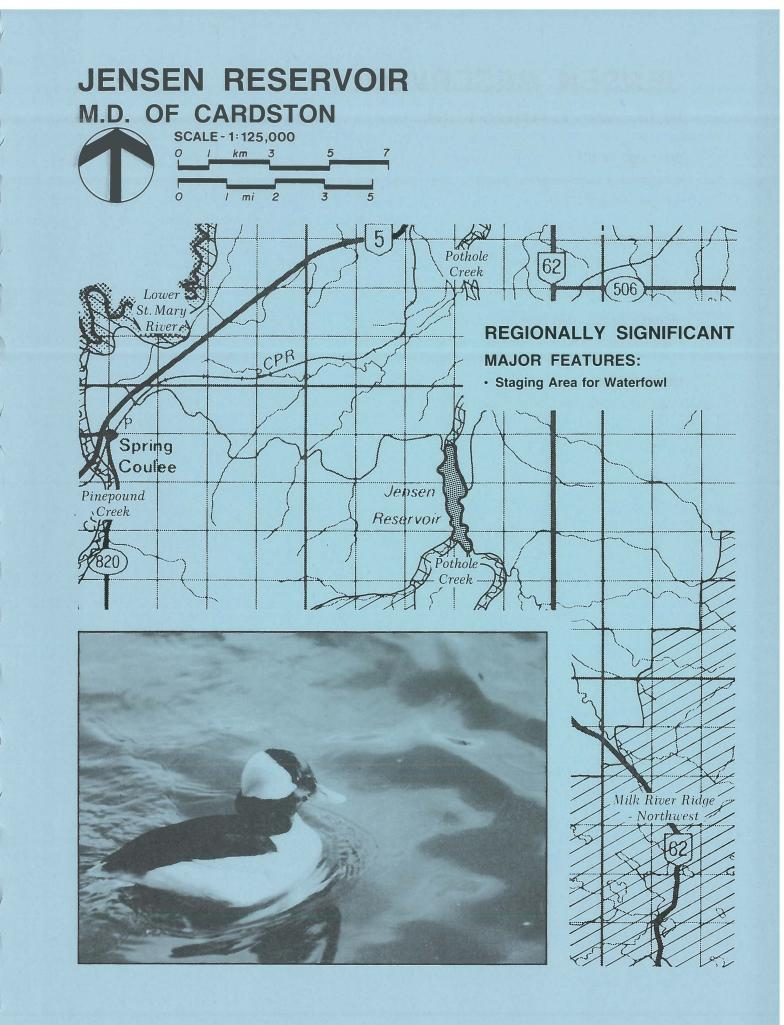
SIGNIFICANCE: Provincial

· glacial erratics of this size are rare in Alberta

MANAGEMENT CONSIDERATIONS:

- the largest "original" Glenwoodville erratic was situated about 1 km southwest of this site but was dynamited and removed
- · several other major erratics in southern Alberta have also been removed

- Barendregt (n.d.)
- Stalker (n.d.)



JENSEN RESERVOIR M.D. OF CARDSTON

SITE LOCATION:

- 10 km south of Magrath
- Tp. 4 Rge. 22 W4

DESCRIPTION:

- · reservoir with no marsh development
- · staging area for waterfowl

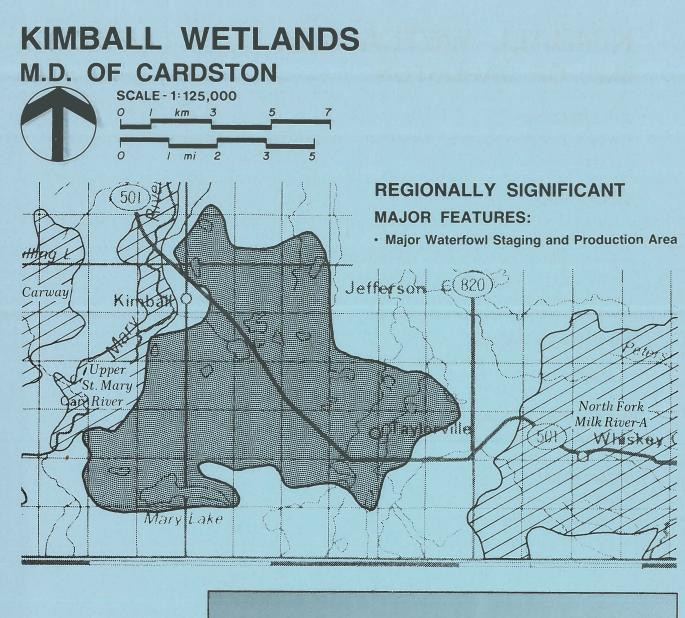
SIGNIFICANCE: Regional

· large bodies of water are local in the region

0

REFERENCES:

· Fish and Wildlife key area maps





KIMBALL WETLANDS M.D. OF CARDSTON

SITE LOCATION:

- · wetland complex east of the St. Mary River
- principally in Tp. 1 Rge. 24 W4

DESCRIPTION:

- variety of permanent and semi-permanent wetlands, including deep marshes in rolling moraine which support diving ducks
- · natural wetlands within a mostly cultivated upland
- · major waterfowl staging and production area
- · includes Mary Lake and Horton Drain Ducks Unlimited project

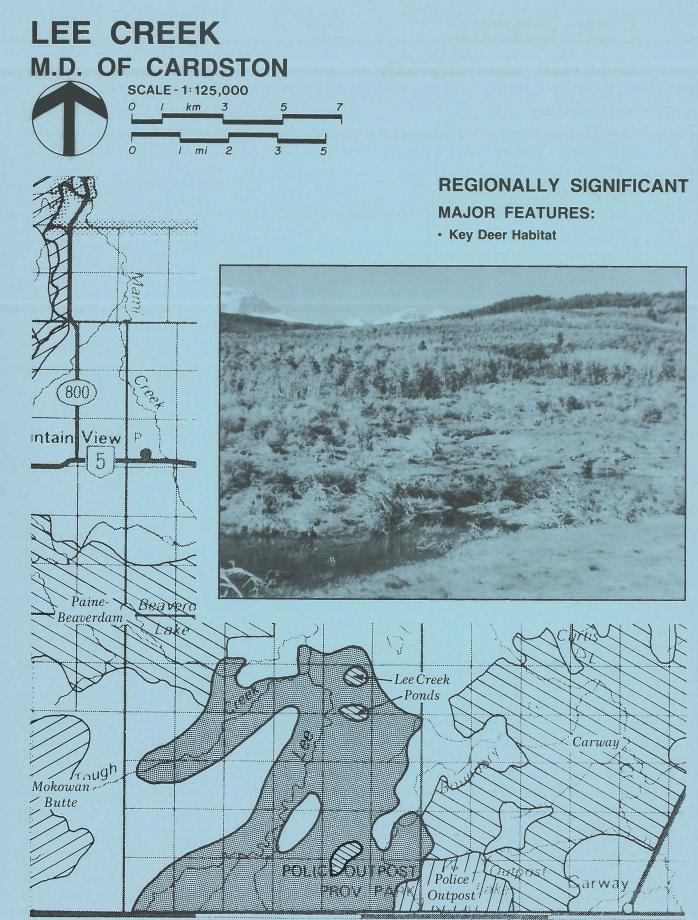
SIGNIFICANCE: Regional

• productive permanent wetlands are local in the region, especially those which support diving ducks

MANAGEMENT CONSIDERATIONS:

• maintaining uncultivated land immediately adjacent these wetlands will keep productivity high

- 1986 field program notes
- · Fish and Wildlife key area maps



LEE CREEK M.D. OF CARDSTON

SITE LOCATION:

- · valleys of Tough and Lee Creeks
- Tp. 1 and 2 Rge. 27 W4

DESCRIPTION:

- extensive montane habitat, transitional to foothills parkland
- key White-tailed Deer habitat
- · high potential for several rare plants

SIGNIFICANCE:


· key deer habitat

MANAGEMENT CONSIDERATIONS:

· heavy grazing reduces the suitability of the area for many kinds of wildlife and plants

Ĵ

- 1986 field program notes
- Fish and Wildlife key area maps



LEE CREEK PONDS M.D. OF CARDSTON

SITE LOCATION:

- 12 km southeast of Mountain View
- Section 26 Tp. 1 Rge. 27 W4

DESCRIPTION:

• nesting ponds for Trumpeter Swans (rare birds)

SIGNIFICANCE: Provincial

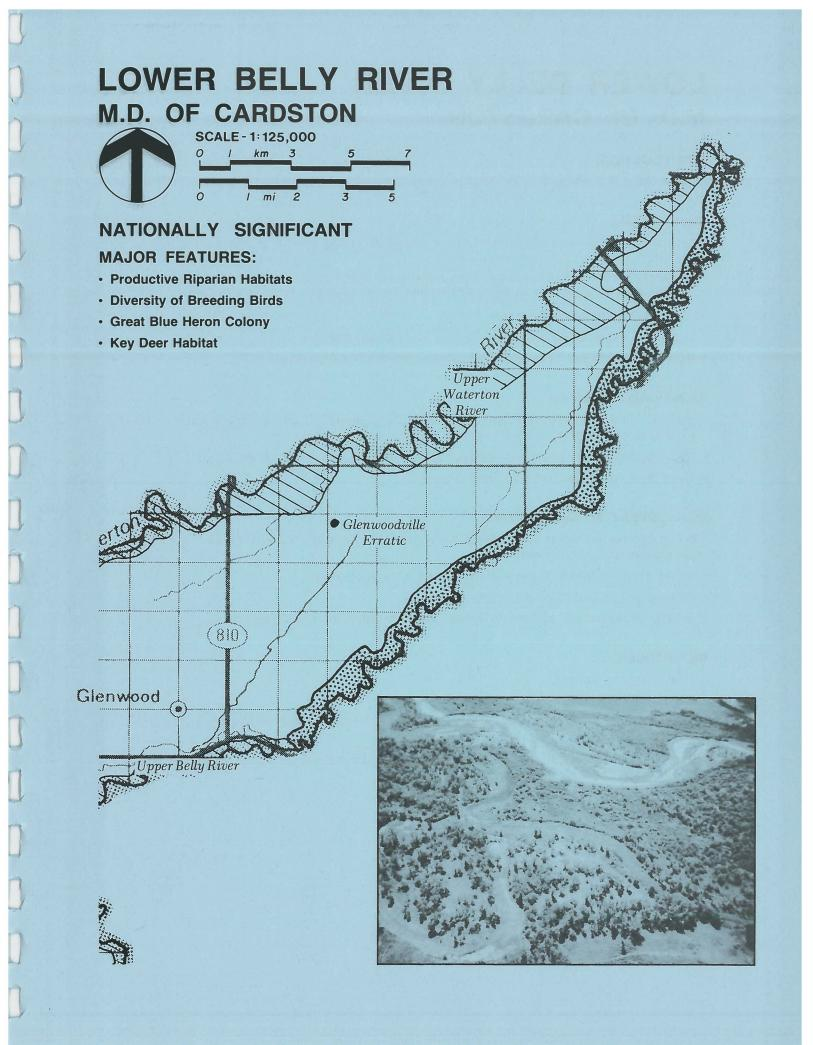
• one of a handful of Trumpeter Swan nesting areas in southern Alberta

MANAGEMENT CONSIDERATIONS:

• minimizing human disturbance during nesting and maintaining the surrounding natural habitat will keep the area attractive to swans

REFERENCES:

· Fish and Wildlife key area maps



LOWER BELLY RIVER M.D. OF CARDSTON

SITE LOCATION:

· valley of the Belly River from the junction of the Waterton River upstream to Glenwood

DESCRIPTION:

- some of the most extensive narrow-leaved cottonwood riparian woodland and shrubbery in Canada
- the largest and most lightly grazed areas are in Section 27 Tp. 6 Rge. 25 W4; Section 32 Tp. 5 Rge. 25 W4; and Sections 5, 8 and 9 Tp. 5 Rge. 26 W4
- · diverse breeding bird populations
- · Great Blue Heron colony in Section 27 Tp. 6 Rge. 25 W4
- · key White-tailed Deer habitat near the junction with the Waterton River


SIGNIFICANCE: National

- extensive and productive riparian habitats are very localized in Alberta and are some of the most threatened habitats in arid and semi-arid regions of the world
- · lightly grazed narrow-leaved cottonwood habitats are particularly uncommon
- · Great Blue Heron colonies are local in Alberta

MANAGEMENT CONSIDERATIONS:

- heavy grazing reduces the suitability of these habitats for a wide variety of wildlife and affects the regeneration of cottonwoods
- · altered stream flow affects the reproduction of cottonwood forests
- · clearing and cultivation eliminate habitat diversity
- · Great Blue Herons are sensitive to human presence during the nesting season

- 1986 field program notes
- Fish and Wildlife key area maps
- Wallis (1980 and 1987) and Cottonwood Consultants (1983) for riparian description and significance
- Bradley and Smith (1986) and Smith and Flake (1981) for impacts of altered stream flow and grazing on cottonwood systems



LOWER ST. MARY RIVER M.D. OF CARDSTON

SITE LOCATION:

• St. Mary River valley from St. Mary Reservoir to Pothole Creek

DESCRIPTION:

- · grassy and rocky valley of the St. Mary River
- · key Mule Deer and White-tailed Deer habitat
- massive rock outcrops with abundant ammonite fossils
- saline oxbow lake and reverse geological fault at junction of St. Mary River and Pothole Creek

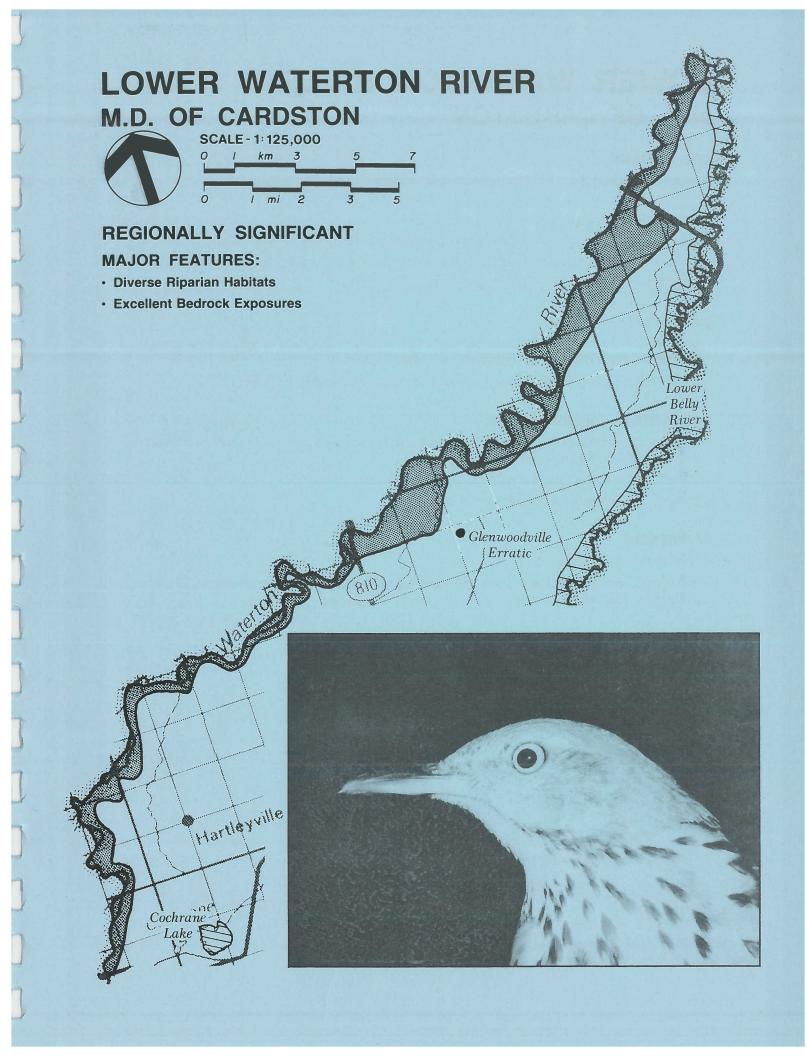
SIGNIFICANCE: Provincial

- · rich ammonite fossil beds are rare in Alberta
- · key deer habitats are localized in the area
- · magnificent sections of Bearpaw formation; among the best in Alberta

MANAGEMENT CONSIDERATIONS:

- · heavy grazing reduces the suitability of valley habitats for a variety of wildlife
- clearing and cultivation eliminate habitat diversity

- · Fish and Wildlife key area maps
- Russell and Landes (1940) for geological data



LOWER WATERTON RIVER M.D. OF CARDSTON

SITE LOCATION:

· valley of Waterton River from Waterton dam downstream to junction with Belly River

DESCRIPTION:

- · diverse riparian woodland, shrubbery and grasslands along a narrow river valley corridor
- excellent bedrock exposures from Waterton dam to Sections 1 and 2 Tp. 5 Rge. 28 W4
- extends into M.D. of Pincher Creek west of the Waterton River


SIGNIFICANCE: Regional

- productive riparian habitats are very localized in Alberta and are some of the most threatened habitats in arid and semi-arid regions of the world
- · natural habitat along the river valley serves as a corridor for wildlife movement

MANAGEMENT CONSIDERATIONS:

- heavy grazing reduces the suitability of these habitats for a wide variety of wildlife and affects the regeneration of cottonwoods
- altered stream flow affects the reproduction of cottonwood forests
- · clearing and cultivation eliminate habitat diversity

- 1986 field program notes
- Bradley and Smith (1986) and Smith and Flake (1981) for impacts of altered stream flow and grazing on cottonwood systems



LUMPY BUTTE M.D. OF CARDSTON

SITE LOCATION:

- · 3 km northeast of Woolford
- Sections 13 and 14 Tp. 3 Rge. 24 W4

DESCRIPTION:

- permanent and semi-permanent wetlands, including deep marshes in rolling moraine which support diving ducks
- · waterfowl staging and production area

SIGNIFICANCE: Regional


• productive permanent wetlands are local in the region, especially those which support diving ducks

MANAGEMENT CONSIDERATIONS:

· maintaining uncultivated land immediately adjacent these wetlands will keep productivity high

REFERENCES:

• 1986 field program notes



MILK RIVER RIDGE – NORTHEAST M.D. OF CARDSTON

SITE LOCATION:

- northeast portion of Milk River Ridge
- Tp. 2 Rge. 19 and 20 W4

DESCRIPTION:

- part of extensive foothills grassland extending into the County of Warner
- · wetlands with some waterfowl production, especially in wetter years
- · key Antelope habitat in southern portion

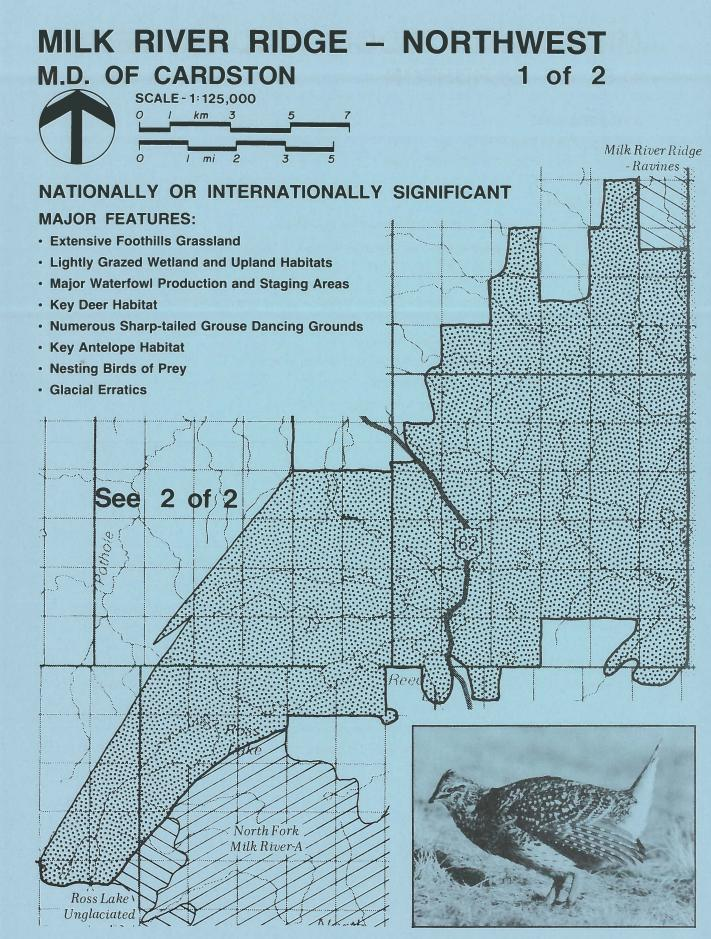
SIGNIFICANCE: Provincial

• part of the only extensive area of foothills grassland in Alberta

MANAGEMENT CONSIDERATIONS:

- · heavy grazing will reduce the suitability of the area for many plants and wildlife
- · cultivation eliminates many native plants and animals

- 1986 field program notes
- Fish and Wildlife key area maps



Mikest +

MILK RIVER RIDGE – NORTHWEST M.D. OF CARDSTON 1 of 2

SITE LOCATION:

- · 20 km south of Magrath
- Tp. 2, 3 and 4 Rge. 21, 22 and 23 W4

DESCRIPTION:

- part of largest remaining foothills grassland area in Canada
- · lightly grazed fescue grasslands, wetlands and ravine shrubbery
- Ross Lake is a large open water body which is a major waterfowl moulting and staging area; grazing levels along the shoreline are low in many areas
- large wetlands in the vicinity of and including Reed Lake are major waterfowl production and staging areas and support diving ducks and Eared Grebes
- · key Mule Deer and White-tailed Deer habitat
- numerous Sharp-tailed Grouse dancing grounds on uplands
- key Antelope habitat in southeastern portion
- report of a Sage Grouse dancing ground needs confirmation
- Yellow-bellied Marmots (uncommon mammal)
- historic Peregrine Falcon (endangered species) and current Ferruginous Hawk (threatened species) nesting area in Section 19 - Tp. 3 - Rge. 23 - W4
- several erratics of the McNeill Erratics Train

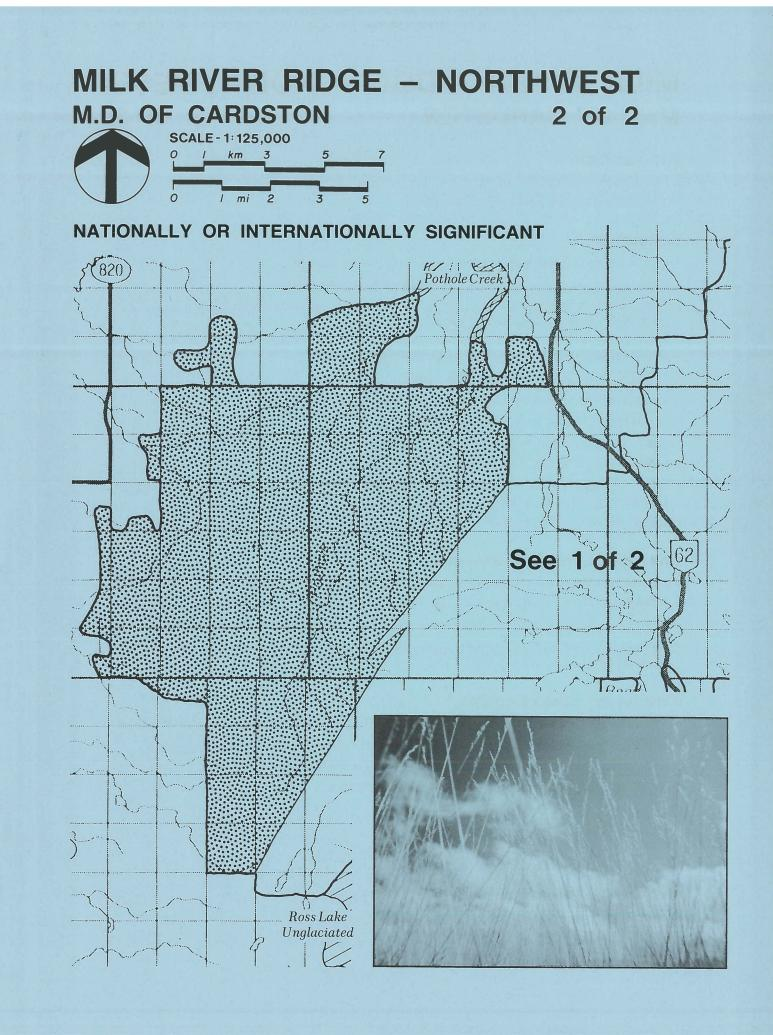
SIGNIFICANCE: National or International

- · the most extensive area of well-managed foothills grassland in Canada
- the McIntyre Ranch comprises the largest part of this unit and is particularly well-managed
- ungrazed or lightly grazed wetland shores are rare in Alberta's grassland region
- permanent and productive wetlands, especially those which support diving ducks are very local in the region

MANAGEMENT CONSIDERATIONS:

- · continued light grazing will help maintain the diversity of plants and wildlife which inhabit the area
- · cultivation would reduce habitat diversity and eliminate many native plants and animals
- · maintenance of native grasslands provides feeding areas for birds of prey
- good potential for reintroduction of endangered species

- 1986 field program notes
- · Fish and Wildlife key area maps
- Clark (1984) for Sharp-tailed Grouse dancing grounds
- Canadian Wildlife Service (personal communication)
- · Barendregt (n.d.) for erratics



MILK RIVER RIDGE - NORTHWESTM.D. OF CARDSTON2 of 2

SITE LOCATION:

- 25 km south of Magrath
- Tp. 2, 3 and 4 Rge. 21, 22 and 23 W4

DESCRIPTION:

- · part of the largest remaining foothills grassland area in Canada
- · lightly grazed fescue grasslands, wetlands and ravine shrubbery
- Ross Lake is a large open water body which is a major waterfowl moulting and staging area; grazing levels along the shoreline are low in many areas
- large wetlands in the vicinity of and including Reed Lake are major waterfowl production and staging areas and support diving ducks and Eared Grebes
- · key Mule Deer and White-tailed Deer habitat
- numerous Sharp-tailed Grouse dancing grounds on uplands
- key Antelope habitat in southeastern portion
- report of a Sage Grouse dancing ground needs confirmation
- Yellow-bellied Marmots (uncommon mammal)
- historic Peregrine Falcon (endangered species) and current Ferruginous Hawk (threatened species) nesting area in Section 19 - Tp. 3 - Rge. 23 - W4
- several erratics of the McNeill Erratics Train

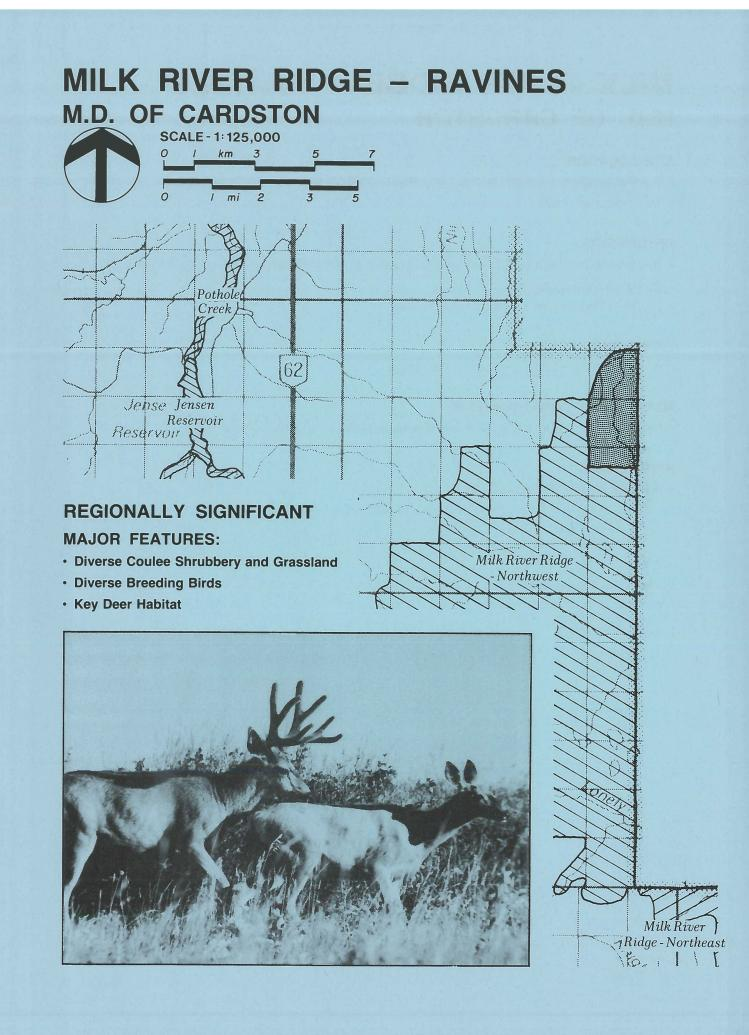
SIGNIFICANCE: National or International

- · the most extensive area of well-managed foothills grassland in Canada
- the McIntyre Ranch comprises the largest part of this unit and is particularly well-managed
- · ungrazed or lightly grazed wetland shores are rare in Alberta's grassland region
- permanent and productive wetlands, especially those which support diving ducks are very local in the region

MANAGEMENT CONSIDERATIONS:

- · continued light grazing will help maintain the diversity of plants and wildlife which inhabit the area
- · cultivation would reduce habitat diversity and eliminate many native plants and animals
- · maintenance of native grasslands provides feeding areas for birds of prey
- · good potential for reintroduction of endangered species

- 1986 field program notes
- · Fish and Wildlife key area maps
- Clark (1984) for Sharp-tailed Grouse dancing grounds
- Canadian Wildlife Service (personal communication)
- Barendregt (n.d.) for erratics



MILK RIVER RIDGE – RAVINES M.D. OF CARDSTON

SITE LOCATION:

- ravines along the north slope of the Milk River Ridge south of the Milk River Ridge Reservoir
- Tp. 4 Rge. 21 W4

DESCRIPTION:

- deep ravines with a variety of shrub and grass habitats; surrounded mainly by cultivated land
- diversity of breeding birds
- key Mule Deer and White-tailed Deer habitat

SIGNIFICANCE: Regional

· diverse coulee habitats are local in the region

MANAGEMENT CONSIDERATIONS:

· heavy grazing reduces the suitability of these habitats for a variety of wildlife


REFERENCES:

• Fish and Wildlife key area maps

MILK RIVER RIDGE – UNGLACIATED M.D. OF CARDSTON SCALE - 1: 125,000 0 1 km 3 5 7

5

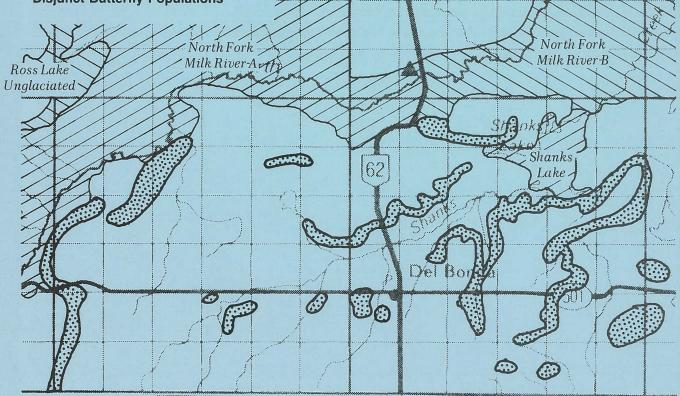
NATIONALLY SIGNIFICANT



AZM

MAJOR FEATURES:

- Unglaciated Plateau
- Numerous Rare or Disjunct Plants
- Disjunct Butterfly Populations



MILK RIVER RIDGE – UNGLACIATED M.D. OF CARDSTON

SITE LOCATION:

- unglaciated portion of the Milk River Ridge
- Tp. 1 Rge 21 to 23 W4

DESCRIPTION:

- unglaciated plateau of the Milk River Ridge, south of the Milk River
- numerous rare or disjunct plants including tufted hymenopappus (<u>Hymenopappus filifolius</u>), hare-footed locoweed (<u>Oxytropis lagopus</u>), gray hawksbeard (<u>Crepis intermedia</u>), and American thoroughwax (<u>Bupleurum americanum</u>)
- disjunct populations of clouded Parnassian butterflies (Parnassius phoebus)

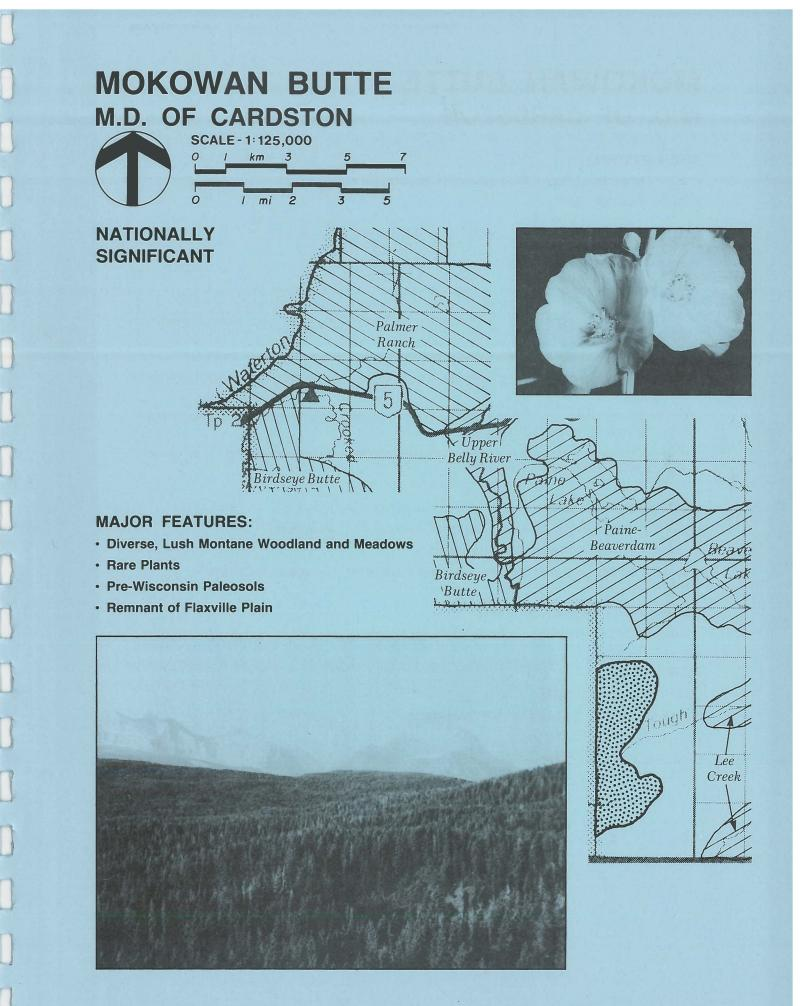
SIGNIFICANCE: National

- the Milk River Ridge contains one of three unglaciated areas on the Plains of Canada
- numerous rare plants

MANAGEMENT CONSIDERATIONS:

- · heavy grazing or cultivation would eliminate several rare plants
- gravel operations along plateau rims can have significant local impacts on rare plant communities

- 1986 field program notes
- N. Kondla (personal communication) for butterflies
- · Packer and Bradley (1984) and Wallis (1986) for rare plant status
- Shetson (1980) and Stalker (1961) for glacial geology



MOKOWAN BUTTE M.D. OF CARDSTON

SITE LOCATION:

- along the eastern edge of Waterton Lakes National Park
- Tp. 1 Rge. 28 W4

DESCRIPTION:

- · highest parts of Mokowan Butte
- · lush montane woodland
- rare plants such as mountain brome (<u>Bromus vulgaris</u>), melic grass (<u>Melica smithii</u>), Alaska onion grass (<u>Melica subulata</u>), and mountain hollyhock (<u>Iliamna rivularis</u>); several are rare in Canada
- uncommon birds such as Steller's Jay
- diverse habitats including rock outcrops, lush flower meadows, lodgepole pine, Douglas fir, and aspen woodland
- pre-Wisconsin paleosols (buried soil horizons from prehistoric times); best and most complete single section yet observed in the region
- one of about twelve remnants of the Miocene-Pliocene Flaxville Plain, only known in southwestern Alberta and northwestern Montana

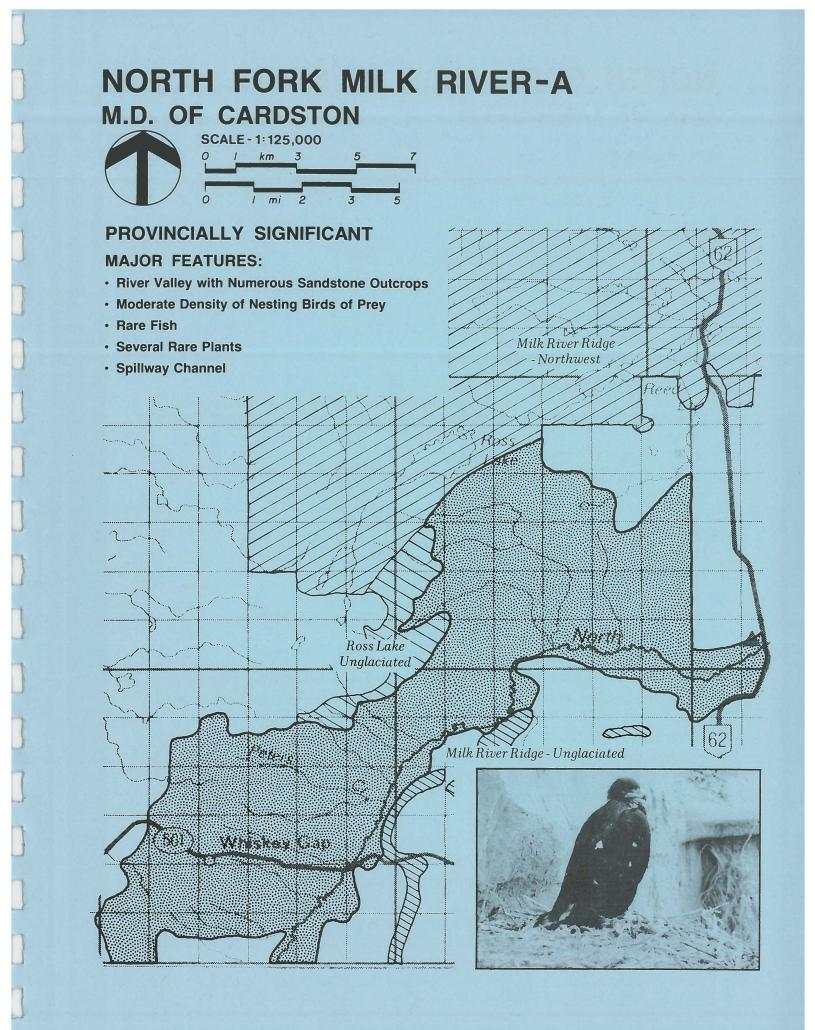
SIGNIFICANCE: National

- part of the highly significant Waterton Lakes National Park ecosystem
- · several rare or uncommon plants and animals
- · some of the best pre-Wisconsin paleosol and Flaxville Plain examples in Canada

MANAGEMENT CONSIDERATIONS:

· heavy grazing will reduce the suitability of the site for several rare species of plants and animals

- 1986 field program notes
- · Packer and Bradley (1984) for rare plant status
- Karlstrom (1985) for paleosols
- · Horberg (1954) for Flaxville Plain



NORTH FORK MILK RIVER-A M.D. OF CARDSTON

SITE LOCATION:

- · North Milk River valley and surrounding uplands, west of Highway 62
- Tp. 1 and 2 Rge. 20 to 23 W4

DESCRIPTION:

- moderately incised valley with numerous sandstone outcrops
- moderate density of nesting birds of prey, including Ferruginous Hawks (threatened species) and Golden Eagles
- · historical Peregrine Falcon nest site
- interesting sandstone rock formations
- Yellow-bellied Marmot (uncommon mammal)
- Mottled Sculpin (rare fish)
- rare plants including American thoroughwax (<u>Bupleurum americanum</u>), western blue flag (<u>Iris missouriensis</u>), Cusick's paintbrush (<u>Castilleja cusickii</u>) and hare-footed locoweed (<u>Oxytropis lagopus</u>)
- spillway channel at Whiskey Gap
- remnant of pre-glacial erosional surface at U.S. boundary in Sections 1, 2, 11 and 12 Tp. 1 -Rge. 23 - W4

SIGNIFICANCE: Provincial


- · productive bird of prey habitats are very local in Alberta
- · extensive natural habitat
- · concentration of rare plants and animals
- the only exposure of the No. 3 bench pre-glacial erosional surface in Alberta

MANAGEMENT CONSIDERATIONS:

- some birds of prey like Golden Eagles are sensitive to human activity during the nesting season
- maintaining adjacent upland grasslands in native species provides feeding habitat for birds of prey
- in Alberta, Mottled Sculpins are found only in the Milk River and upper St. Mary River
- · cultivation reduces habitat diversity and eliminates many native plants and animals
- · heavy grazing reduces the suitability of moist grassland habitats for several rare plant species

SPECIES:

- 1986 field program notes
- · Fish and Wildlife key area maps
- · Packer and Bradley (1984) and Wallis (1986) for rare plant status
- de Vries (1966) for western blue flag
- Paetz and Nelson (1970) and Clayton and Ash (1980) for fish
- Beaty (1975) for spillway description
- Horberg (1954) for pre-glacial land surface



NORTH FORK MILK RIVER-B M.D. OF CARDSTON

SITE LOCATION:

- North Milk River valley and surrounding uplands, east of Highway 62 to Lonely Valley Creek
- Tp. 2 Rge. 20 and 21 W4

DESCRIPTION:

- · extensive grassland and incised valley with some sandstone outcrops
- key Antelope habitat
- glacial spillway along Lonely Valley
- erratics of the McNeill Erratics Train
- good potential for nesting birds of prey on rock outcrops in Sections 10, 13 and 14 of Tp. 2 -Rge. 21 - W4
- Mottled Sculpin (rare fish)
- · Yellow-bellied Marmot (uncommon mammal)

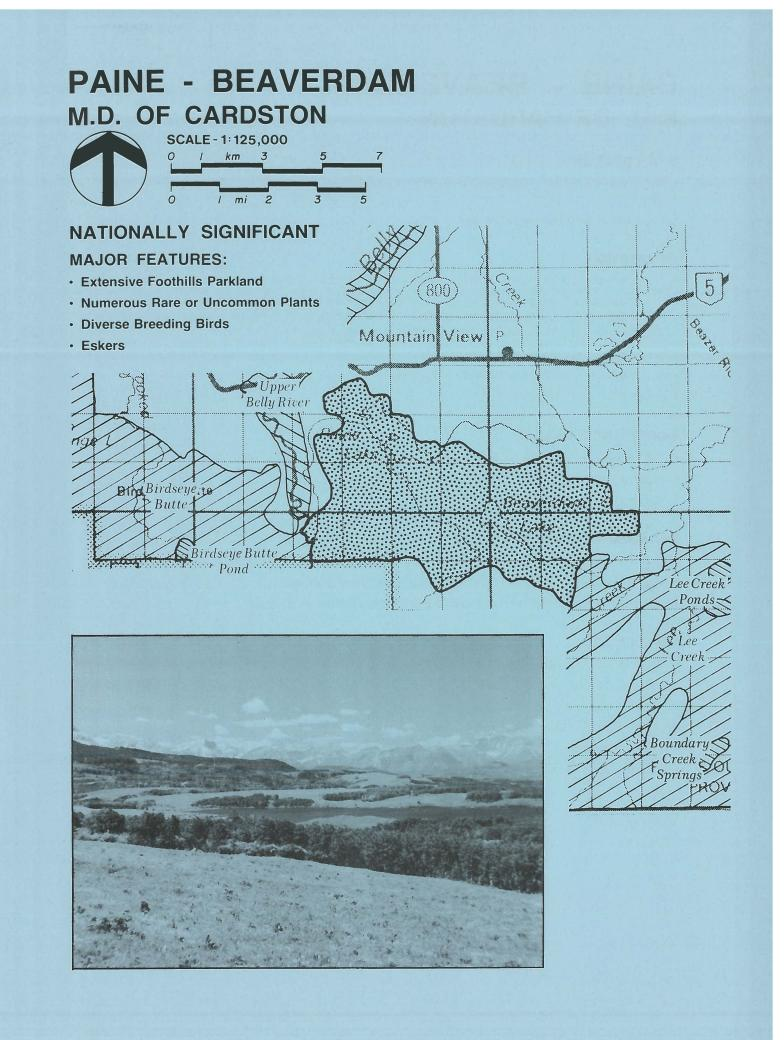
SIGNIFICANCE: Regional

- · extensive natural habitat
- · key Antelope habitats are local in the region
- · glacial erratics are local in the region
- in Alberta, Mottled Sculpins are confined to the Milk River and upper St. Mary River

MANAGEMENT CONSIDERATIONS:

· cultivation reduces the habitat diversity and eliminates many native plants and animals

- 1986 field program notes
- · Fish and Wildlife key area maps
- Barendregt (n.d.) for erratics
- · Beaty (1975) for spillway description
- · Clayton and Ash (1980) for fish



PAINE – BEAVERDAM M.D. OF CARDSTON

SITE LOCATION:

- encompasses an arc extending from Paine Lake through Beaverdam Lake, almost to Tough Creek
- Tp. 1 and 2 Rge. 27 and 28 W4

DESCRIPTION:

- · extensive willow and aspen foothills parkland, some lands in good condition
- numerous rare or uncommon plants including waterleaf (<u>Hydrophyllum capitatum</u>), blue phlox (<u>Phlox alyssifolia</u>), sweet marsh ragwort (<u>Senecio hydrophylloides</u>). slender-leaved spring beauty (<u>Montia linearis</u>) and Cusick's paintbrush (<u>Castilleja cusickii</u>)
- diverse breeding bird populations
- rare birds such as the Black-headed Grosbeak
- eskers

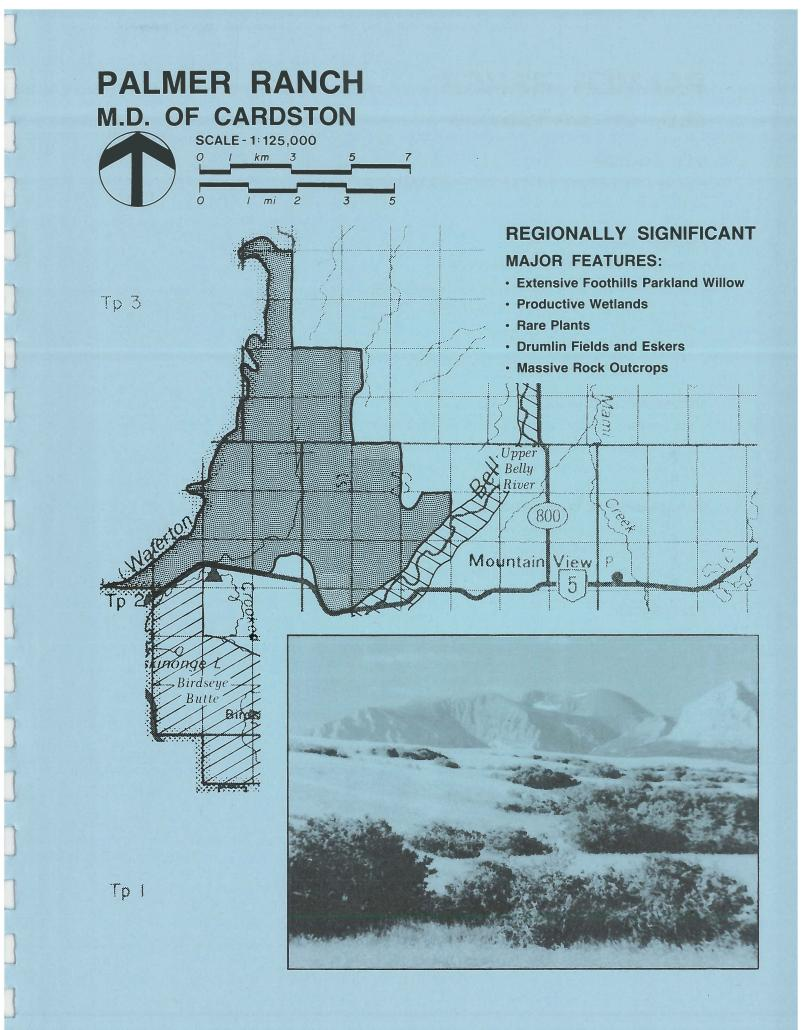
SIGNIFICANCE: National

- part of the Waterton Lakes National Park ecosystem
- · lightly grazed moist foothills parkland habitats are rare in Canada
- · numerous plants which are rare in Canada

MANAGEMENT CONSIDERATIONS:

- · heavy grazing will reduce the suitability of the area for many kinds of wildlife and plants
- · brome and timothy invasion is crowding out rare native plants
- · cultivation would eliminate many native plants and animals

- Wallis (1970 and 1987)
- Cottonwood Consultants (1983)
- 1986 field program notes
- Fish and Wildlife key area maps
- Packer and Bradley (1984) and Wallis (1986) for rare plant status
- Stalker (1958) for eskers



PALMER RANCH M.D. OF CARDSTON

SITE LOCATION:

- between the Belly and Waterton Rivers north of Highway 5
- Tp. 2 and 3 Rge. 28 and 29 W4

DESCRIPTION:

- · extensive foothills parkland willow habitat
- · numerous small wetlands, some waterfowl production
- rare plants along the Waterton River valley including American thoroughwax (<u>Bupleurum</u> <u>americanum</u>)
- · drumlin fields and eskers
- · massive rock outcrops along the Waterton River


SIGNIFICANCE: Regional

- · few extensive areas of willow parkland remain in the region
- · concentrations of wetlands are uncommon in the region
- · drumlins and eskers are locally distributed in the region

MANAGEMENT CONSIDERATIONS:

- timothy and brome invasion into native grasslands is crowding out several native species of plants
- · heavy grazing will reduce populations of rare native plants
- · cultivation would eliminate many native plants and animals

- 1986 field program notes
- · Packer and Bradley (1984) and Wallis (1986) for rare plant status
- Stalker (1958) for surficial geology



PILLING LAKE WETLANDS M.D. OF CARDSTON

SITE LOCATION:

- 10 km NNW of Carway; wetlands at Pilling Lake and to the northwest
- southwest corner of Tp. 2 Rge. 25 W4

DESCRIPTION:

· waterfowl staging and production area

SIGNIFICANCE: Regional

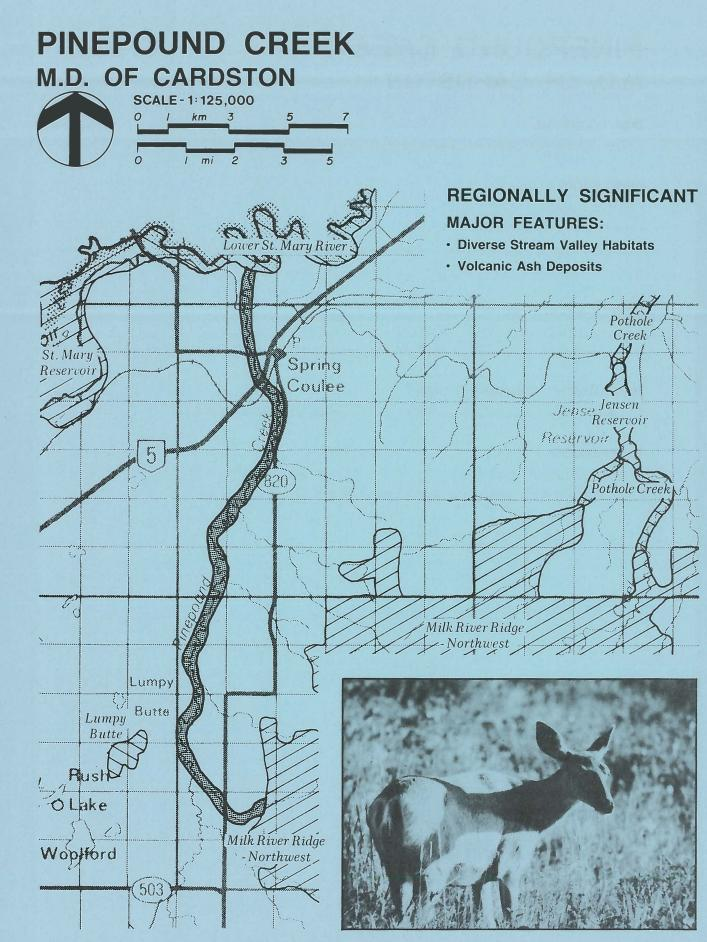
· productive wetlands are local in the region

MANAGEMENT CONSIDERATIONS:

· maintaining uncultivated land immediately adjacent these wetlands will keep productivity high

REFERENCES:

1986 field program notes



PINEPOUND CREEK M.D. OF CARDSTON

SITE LOCATION:

· Pinepound Creek valley from the St. Mary River upstream to the Milk River Ridge

DESCRIPTION:

- narrow corridor
- · shallow small stream valley
- · diversity of natural grassland and shrub habitats, beaver dams
- · good deposits of volcanic ash exposed along streambanks


SIGNIFICANCE: Regional

- natural diverse stream valley, some of the only remaining natural habitat in this area
- good exposures of volcanic ash deposits are local in the region, may be of provincial significance

MANAGEMENT CONSIDERATIONS:

· heavy grazing will reduce the suitability of this habitat for a variety of wildlife

- 1986 field program notes
- Horberg and Robie (1955) and Stalker (1963) for ash deposits



NATIONALLY SIGNIFICANT

MAJOR FEATURES:

- Numerous Rare Plants
- Productive Marshes
- Ungrazed Foothills Parkland
- Diverse Breeding Birds

POLICE OUTPOST M.D. OF CARDSTON

SITE LOCATION:

- 7 km west of Carway
- Tp. 1 Rge. 26 W4

DESCRIPTION:

- diverse foothills parkland area encompassing Boundary Creek wetlands, Police Outpost Provincial Park and surrounding lands
- the rare western blue flag plant (Iris missouriensis) is located along the shore of Police Lake
- numerous rare plants including conimitella (<u>Conimitella williamsii</u>), one-flowered goldenweed (<u>Haplopappus uniflorus</u>), blue phlox (<u>Phlox alyssifolia</u>), arrow-leaved rattlesnake-root (<u>Pre-nanthes sagittata</u>), sharptooth angelica (<u>Angelica arguta</u>), sweet marsh ragwort (<u>Senecio hydro-phylloides</u>), and Cusick's paintbrush (<u>Castilleja cusickii</u>)
- productive marshes along Boundary Creek
- ungrazed woodlands, wetlands and grassland at Police Outpost Provincial Park
- diverse breeding bird populations
- uncommon birds (Black-headed Grosbeak)


SIGNIFICANCE: National

- numerous rare plants; one of three naturally occurring populations of western blue flag in Canada
- · ungrazed and productive habitats
- ungrazed moist foothills grassland is rare in Canada

MANAGEMENT CONSIDERATIONS:

- · heavy grazing would result in the loss of several key plants and wildlife
- · cultivation reduces habitat diversity and eliminates many native plants and wildlife
- · recreational use can have locally heavy impacts on fragile habitats

- 1986 field program notes
- Wallis (1980 and 1987)
- · Packer and Bradley (1984) and Wallis (1986) for rare plant status
- · Crack and Danielson (1974) for general natural history data



POTHOLE CREEK M.D. OF CARDSTON

SITE LOCATION:

• valley of Pothole Creek from junction with St. Mary River south to Jensen Reservoir and small corridors south of Jensen Reservoir to the Milk River Ridge

DESCRIPTION:

- narrow valley of Pothole Creek with a variety of low and tall shrub, moist meadow and grassland habitats
- nesting Ferruginous Hawks (threatened species) in SE16 Tp. 7 Rge 21 W4
- · key White-tailed Deer habitat


SIGNIFICANCE: Regional

- · this constitutes some of the only remaining wildlife habitat in the area
- · Ferruginous Hawk nesting areas are local in the region

MANAGEMENT CONSIDERATIONS:

- · heavy grazing reduces the suitability of these habitats for a variety of wildlife
- maintenance of natural habitats in adjacent uplands provides feeding areas for Ferruginous Hawks

- 1986 field program notes
- · Fish and Wildlife key area maps



ROSS LAKE UNGLACIATED M.D. OF CARDSTON

SITE LOCATION:

- 2 km south of Ross Lake on the Milk River Ridge
- Tp. 1 and 2 Rge. 22 and 23 W4

DESCRIPTION:

- unglaciated plateau of the Milk River Ridge, north of the Milk River
- numerous rare or disjunct plants including tufted hymenopappus (<u>Hymenopappus filifolius</u>), hare-footed locoweed (<u>Oxytropis lagopus</u>), gray hawksbeard (<u>Crepis intermedia</u>), umber pussytoes (<u>Antennaria umbrinella</u>), Raynold's sedge (<u>Carex raynoldsii</u>), Colorado rush (<u>Juncus confusus</u>) and American thoroughwax (<u>Bupleurum americanum</u>)
- disjunct populations of clouded Parnassian butterflies (Parnassius phoebus)
- rare birds (Baird's Sparrow)
- · lush lightly grazed and unglaciated foothills grassland on the Ross Lake Community Pasture

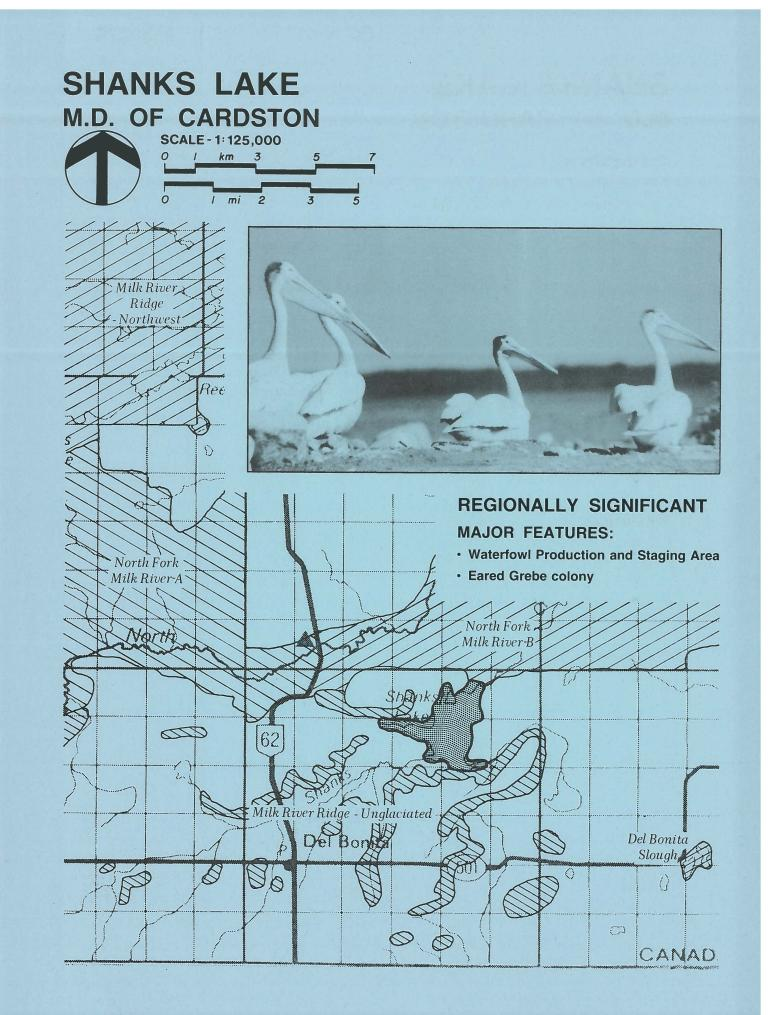
SIGNIFICANCE: National

- the Milk River Ridge contains one of three unglaciated areas on the Plains of Canada
- the Ross Lake area has the largest remaining area of uncultivated, unglaciated foothills grassland area on the Milk River Ridge
- numerous rare plants

MANAGEMENT CONSIDERATIONS:

- · heavy grazing or cultivation would eliminate several rare plants
- gravel operations along the plateau rim can have significant local impacts on rare plant communities

- 1986 field program notes
- Wallis (1987)
- Packer and Bradley (1984) and Wallis (1986) for rare plant status
- Shetson (1980) and Stalker (1961) for glacial geology
- N. Kondla (personal communication) for butterflies



SHANKS LAKE M.D. OF CARDSTON

SITE LOCATION:

- 6 km northeast of Del Bonita
- northeast part of Tp. 1 Rge. 21 W4

DESCRIPTION:

- · large lake with some marsh development
- used by Double-crested Cormorants and American White Pelicans
- · waterfowl staging and production area
- · Eared Grebe colony

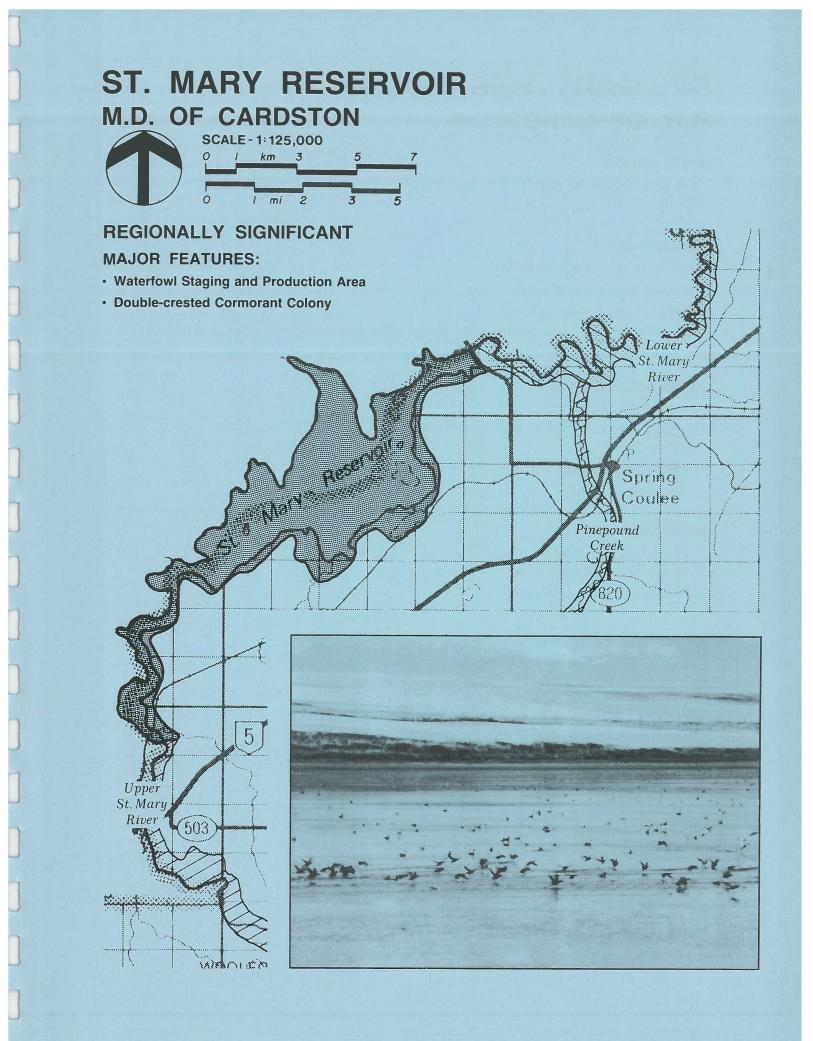
SIGNIFICANCE: Regional

• large and productive water bodies are scarce in the region, especially those which support diving ducks, pelicans and cormorants

MANAGEMENT CONSIDERATIONS:

• relative stability in the water levels and maintenance of adjacent native habitats will be beneficial for waterfowl production

- 1986 field program notes
- · Fish and Wildlife key area maps



ST. MARY RESERVOIR M.D. OF CARDSTON

SITE LOCATION:

- 5 km west of Spring Coulee
- Tp. 4 and 5 Rge. 24 and 25 W4

DESCRIPTION:

- large reservoir on the St. Mary River
- · waterfowl staging and production area
- Double-crested Cormorant colony
- particularly noteworthy for production is a slough on the south side of the reservoir in Sections 22 and 23 - Tp. 4 - Rge. 24 - W4


SIGNIFICANCE: Regional

- · large waterbodies are scarce in the region
- Double-crested Cormorant colonies are local in the region

MANAGEMENT CONSIDERATIONS:

· relative stability in water levels would enhance the waterfowl production

- 1986 field program notes
- · Fish and Wildlife key area maps
- Clark (1982) for cormorant data



ST. MARY TYPE SECTION M.D. OF CARDSTON

SITE LOCATION:

- · east bank of St. Mary River, 10 km west of Welling
- Section 23 Tp. 6 Rge. 23 W4

DESCRIPTION:

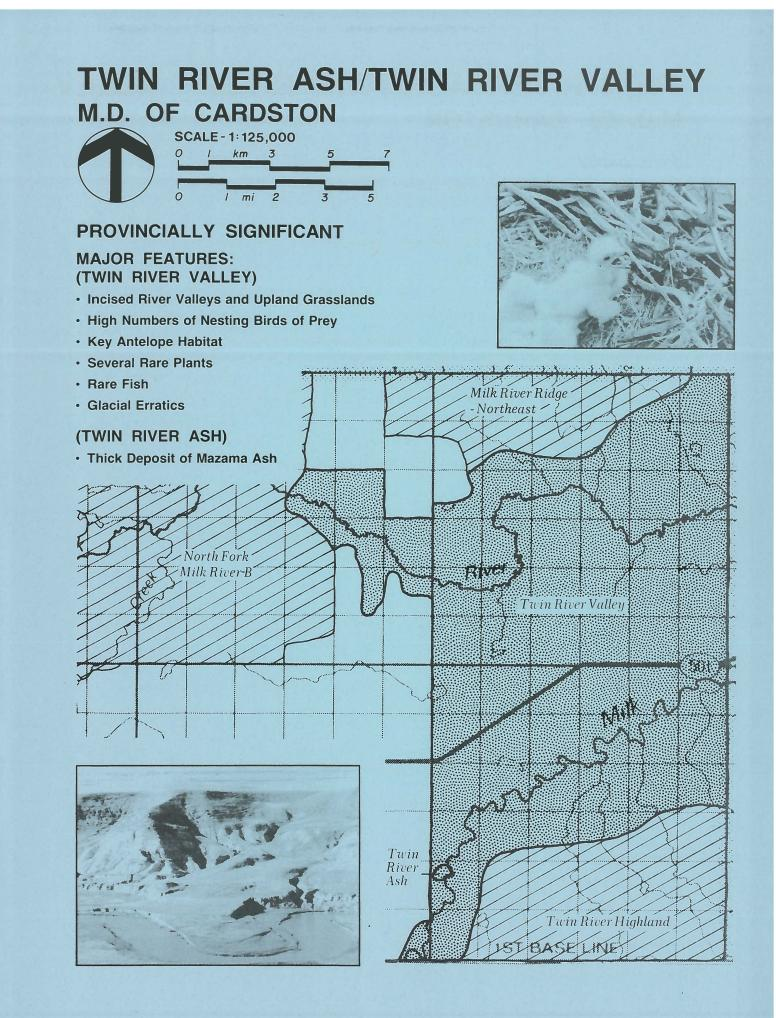
• type locality of Upper Cretaceous rocks of the Blood Reserve Formation

SIGNIFICANCE: International

• geological type localities are unique and form the basis upon which further geological investigations proceed

REFERENCES:

• Barendregt (n.d.) and Russell and Landes (1940)



TWIN RIVER ASH/TWIN RIVER VALLEY M.D. OF CARDSTON

SITE LOCATION:

- North Milk River valley and adjacent uplands from Lonely Valley Creek downstream to the boundary with the County of Warner and South Milk River valley and adjacent uplands
- Tp. 1 and 2 Rge. 19 and 20 W4
- Twin River Ash area is found on the west bank of South Milk River. Twin River Grazing Reserve. Section NW7 - Tp. 1 - Rge. 19 - W4

DESCRIPTION:

- valleys of the North and South Milk Rivers
- incised portions have dense nesting bird of prey populations including Ferruginous Hawks (threatened species), Golden Eagles and Prairie Falcons
- upland grasslands provide hunting area for birds of prey
- · key Antelope habitat in northern portion
- Yellow-bellied Marmot (uncommon mammal)
- one metre thick deposit of Mazama ash (Twin River Ash)
- rare plants including prickly milk vetch (<u>Astragalus kentrophyta</u>) and tufted hymenopappus (<u>Hymenopappus filifolius</u>)
- rare fish (Mottled Sculpin and Finescale Dace)
- erratics of the McNeill Erratics Train
- minor areas of diverse shrubbery and badland terrain along the North Milk River
- · unit continues eastward into County of Warner

SIGNIFICANCE: Provincial

- · areas of nesting bird of prey concentrations are rare in Alberta
- · prickly milk vetch and tufted hymenopappus are rare in Alberta
- Finescale Dace are very local in Alberta
- in Alberta, Mottled Sculpins are known only from the upper St. Mary River and Milk River
- Alberta's thickest known deposit of Mazama ash

MANAGEMENT CONSIDERATIONS:

- some birds of prey (Golden Eagles) are intolerant of human disturbance during the nesting season
- maintenance of extensive areas of native grasslands provides a needed hunting area for many birds of prey

- 1986 field program notes
- · Fish and Wildlife key area maps
- · Barendregt (n.d.) for glacial erratics
- Rene Barendregt (personal communication) for ash deposit

TWIN RIVER HIGHLAND M.D. OF CARDSTON SCALE - 1: 125,000 0 km 3 5 7 0 mi 2 Milk River Ridge - Northeast **REGIONALLY SIGNIFICANT MAJOR FEATURES:** Twin River Extensive Native Grasslands Valley Productive Wetlands 50

Milk River Ridge -Unglaciated 501 CANADA CANADA IST BASE LINE

TWIN RIVER HIGHLAND M.D. OF CARDSTON

SITE LOCATION:

- · 20 km east of Del Bonita
- Tp. 1 Rge. 19 W4

DESCRIPTION:

- extensive grasslands (mixed grassland transitional to foothills grassland)
- · continues eastward into County of Warner
- several wetlands with some waterfowl production in wetter years

SIGNIFICANCE: Regional

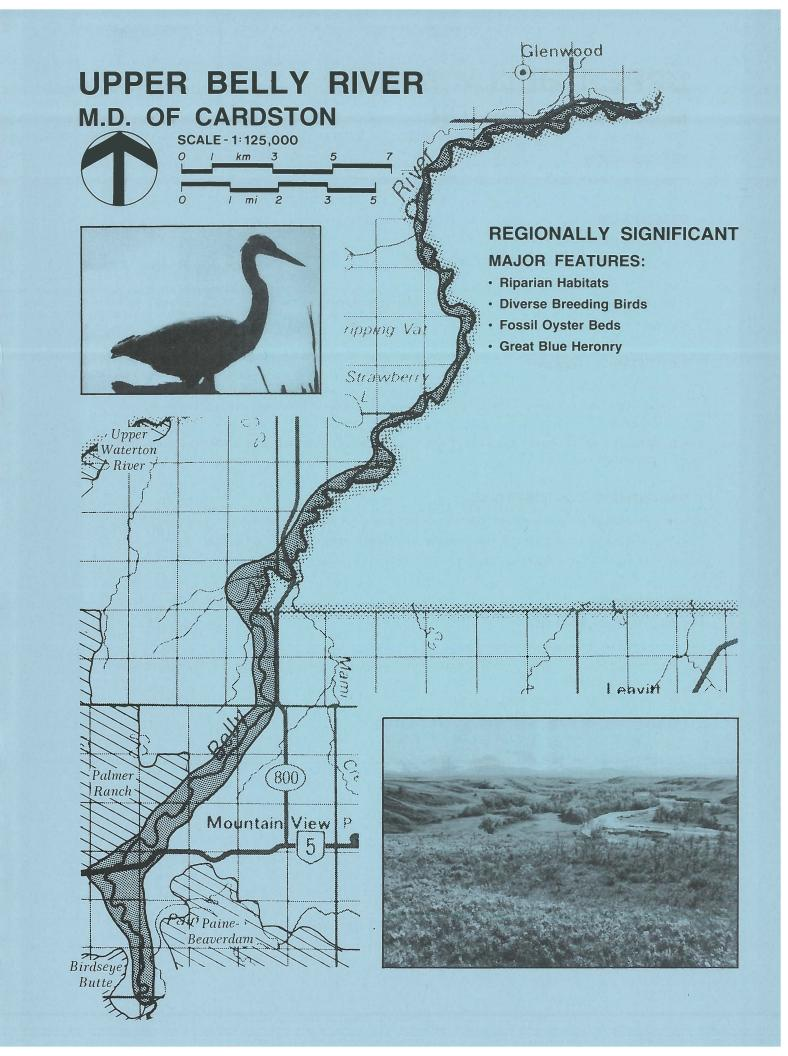
- extensive grasslands are rare in the region and these are coextensive with the grasslands of the Milk River Ridge
- bird of prey feeding areas

MANAGEMENT CONSIDERATIONS:

- cultivation eliminates many native plant and animal species
- · heavy grazing reduces the rarer foothills grasslands species

REFERENCES:

• 1986 field program notes



UPPER BELLY RIVER M.D. OF CARDSTON

SITE LOCATION:

· Belly River valley from Highway 5 north to Glenwood

DESCRIPTION:

- · shallow valley of the Belly River
- · patches of riparian narrow-leaved cottonwood
- diverse breeding bird populations
- 4 metre thick fossil oyster beds in Upper Cretaceous rock in LSD 5 Section 3 Tp. 4 Rge. 27 W4
- · Great Blue Heronry in Section 22 Tp. 4 Rge. 27 W4

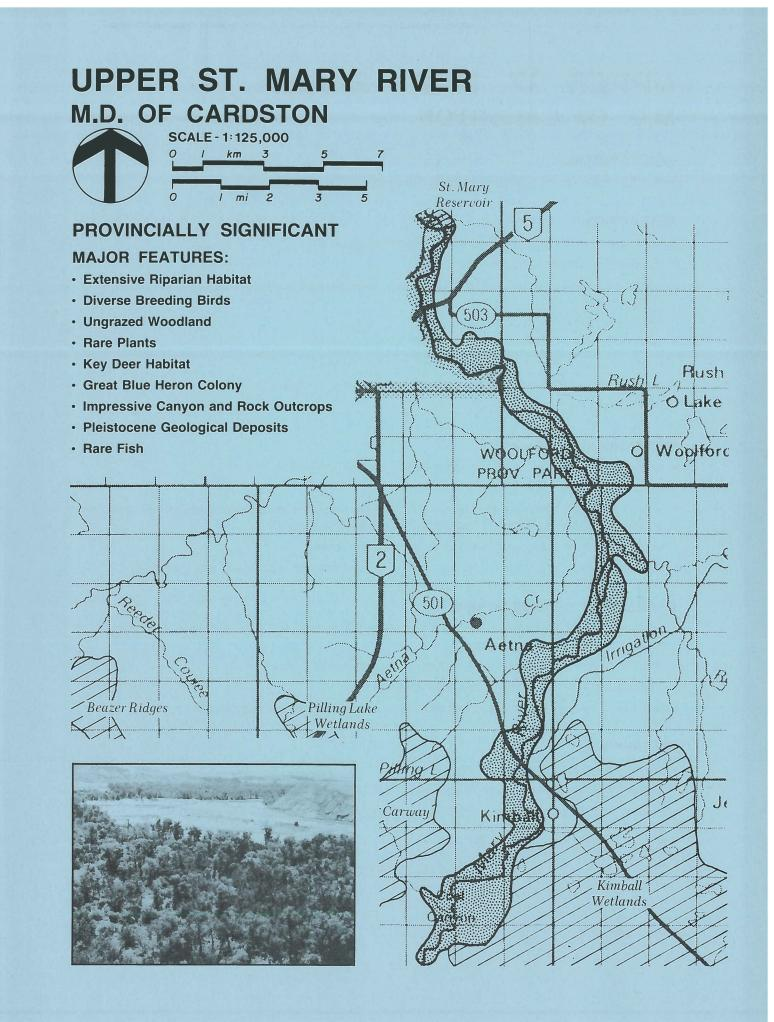
SIGNIFICANCE: Regional

- · some of the only natural habitat in this area
- riparian habitats are some of the most threatened ecosystems in the arid and semi-arid regions of the world
- Great Blue Heron colonies are local in Alberta; this is one of the larger colonies in Alberta with 55 active nests in 1967

MANAGEMENT CONSIDERATIONS:

- · heavy grazing will reduce the suitability of the area for a variety of wildlife
- · Great Blue Herons are sensitive to human presence during the nesting season
- alterations in stream flow can affect regeneration of cottonwoods

- 1986 field program notes
- Fish and Wildlife key area maps
- Bradley and Smith (1986) and Smith and Flake (1981) for effects of altered flow and grazing on riparian habitats
- · Clark (1982) for Great Blue Heron data
- Govett and Byrne (1958) for fossils



UPPER ST. MARY RIVER M.D. OF CARDSTON

SITE LOCATION:

St. Mary River from Highway 5 upstream to the Coal Canyon area

DESCRIPTION:

- extensive riparian narrow-leaved cottonwood and shrubbery
- diverse breeding bird populations
- ungrazed woodland at Woolford Provincial Park, including rare plants such as Douglas hawthorn (Crataegus douglasii)
- · key White-tailed Deer habitat
- · Great Blue Heron colony in Section 5 Tp. 3 Rge. 24 W4
- · impressive canyon and rock outcrops in Coal Canyon area
- good section of Pleistocene deposits in Section 16 Tp. 1 Rge. 25 W4
- rare fish including Mottled Sculpin

SIGNIFICANCE: Provincial

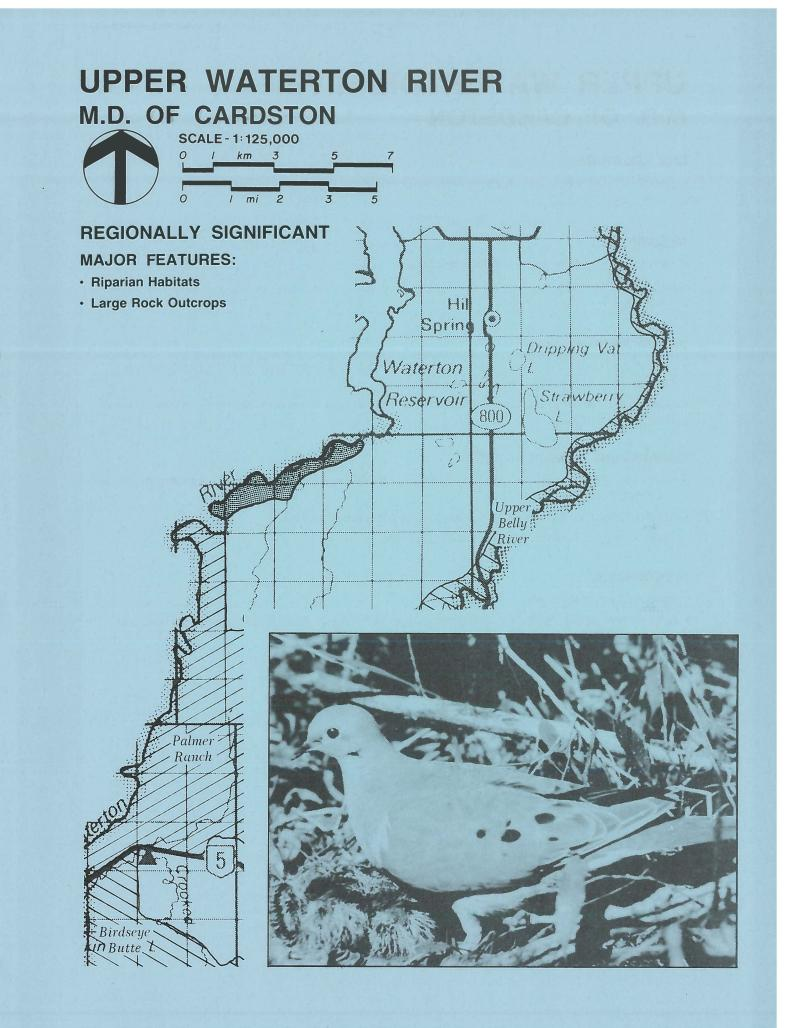
- extensive narrow-leaved cottonwood habitats are local in Alberta
- · Great Blue Heron colonies are local in Alberta
- ungrazed riparian woodlands are rare in Alberta; riparian habitats are some of the most threatened ecosystems in arid and semi-arid regions of the world
- one of the better sections of Pleistocene geology in Alberta
- in Alberta, Mottled Sculpins are known only from the upper St. Mary River and Milk River

MANAGEMENT CONSIDERATIONS:

- heavy grazing reduces the suitability of these habitats for a wide variety of wildlife and affects the regeneration of cottonwoods
- · altered stream flow affects the reproduction of cottonwood forests
- · clearing and cultivation eliminate habitat diversity
- · Great Blue Herons are sensitive to human presence during the nesting season

REFERENCES:

- 1986 field program notes
- Wallis (1980) for description of Woolford Provincial Park and riparian woodlands in general
- Bradley and Smith (1986) and Smith and Flake (1981) for impacts of altered stream flow and grazing on cottonwood systems
- · Paetz and Nelson (1970) for fish
- Packer and Bradley (1984) and Wallis (1986) for rare plant status
- · Fish and Wildlife key area maps
- Clark (1982) for Great Blue Heron data
- Horberg (1954) for Pleistocene geology



UPPER WATERTON RIVER M.D. OF CARDSTON

SITE LOCATION:

- · Waterton River valley from Waterton Reservoir upstream to Dungarvan Creek
- Tp. 3 Rge. 28 W4

DESCRIPTION:

- narrow-leaved cottonwood riparian woodland
- large rock outcrops
- · some areas of heavy grazing

SIGNIFICANCE: Regional

- productive riparian habitats are very localized in Alberta and are some of the most threatened habitats in arid and semi-arid regions of the world
- riparian stands along the Upper Waterton are smaller and more heavily impacted than other stands in the region


MANAGEMENT CONSIDERATIONS:

- heavy grazing reduces the suitability of these habitats for a wide variety of wildlife and affects the regeneration of cottonwoods
- · altered stream flow affects the reproduction of cottonwood forests
- · clearing and cultivation eliminate habitat diversity


REFERENCES:

- 1986 field program notes
- Bradley and Smith (1986) and Smith and Flake (1981) for impacts of altered stream flow and grazing on cottonwood systems

VOLUME II HISTORICAL RESOURCES



Ĵ



OLDMAN RIVER REGIONAL PLANNING COMMISSION HISTORICAL RESOURCES OVERVIEW AND PRELIMINARY INVENTORY AND ASSESSMENT

Prepared for:

COTTONWOOD CONSULTANTS LTD. 615 Deercroft Way S.E. Calgary, Alberta T2J 5V4

By:

B.O.K. Reeves

LIFEWAYS OF CANADA LIMITED 317 - 37 Avenue N.E. Calgary, Alberta T2E 6P6

October 1986

State of the second second

TABLE OF CONTENTS


VOLUME II

			Page
1.0	MET	HODS	1
	1.1	Paleontological Resources	
	1.2	Prehistoric Resources	
	1.3	Historic Resources	
2.0	OVE	RVIEW	
	2.1	The Fossil Record	
	2.2	Native History	
	2.3	White History	
		2.3.1 Whoop-up Country2.3.2 The Ranching Frontier	
		2.3.2 The Ranching Frontier2.3.3 Agriculture, Irrigation and Other Industries	
3.0	SIG	NIFICANT ARCHAEOLOGICAL SITES	
	3.1	Prehistoric Campsites	
	3.2	Bison Kills	
	3.3	Tipi Ring Sites	
	3.4	"Spiritual" Stone Features	
		3.4.1 Cairns	
		3.4.2 Stone Mosaics, "Boulder Pavements" and Effigies	
	3.5	Rock Art Sites	
	3.6	Priority Areas	
	3.7	Recommendations	1
4.0	SIG	NIFICANT HISTORIC SITES	2
	4.1	THEME: Fur Trade	2
	4.2	THEME: Transition from a Nomadic Economy	2
	4.3	SUBTHEME: The Maintenance of Law and Order	2
	4.4	THEME: Ranching SUBTHEME: Ranching as the Basis of the Southern Alberta Economy	2
	4.5	THEME: Settlement	2
	4.6	THEME: Resource Development	2
	4.7	Priority Areas	2
	4.8	Recommendations	2
5.0	CRI	TERIA FOR REGIONALLY SIGNIFICANT FOSSIL SITES	2
	5.1	Bedrock - Paleontological Remains	
		5.1.1 Plants and Invertebrates5.1.2 Marine Vertebrates, Dinosaurs, and Mammals	
	5.2	Unconsolidated Sediments-Gravels, Etc.	

			Page
6.0	CRI	ERIA FOR REGIONALLY SIGNIFICANT ARCHAEOLOGICAL SITES	. 31
6.1		Environmental Parameters	. 31
		6.1.1 Landform/Location 6.1.2 Water Bodies	
6.2		Internal Site Parameters	. 33
		6.2.1 Site Contents	. 33
		6.2.2 Site Stratigraphy	
		6.2.3 Site Dating	
		6.2.5 Site Uniqueness	
		6.2.6 Site Integrity	
		6.2.7 Site Size	. 36
	6.3	Additional Criteria - Bison Kills	. 36
	6.4	Additional Criteria - Stone Feature Sites	. 37
7.0	CRIT	ERIA FOR REGIONALLY SIGNIFICANT HISTORIC SITES	. 39
8.0	REF	RENCES	. 41
9.0	MAJ	OR ARCHAEOLOGICAL AREA CHECKSHEETS	. 43

1.0 METHODS

- **1.1 Paleontological Resources**
- **1.2 Prehistoric Resources**
- **1.3 Historic Resources**



1.1 PALEONTOLOGICAL RESOURCES

Fossil finds have been made in the Oldman River Region. Those of regional, provincial and national/international significance are relatively uncommon. These finds are published in various reports and have not been summarized in the geological literature. A search of this literature was not undertaken for this study, rather the "Paleontological Sensitivity Map" published by Alberta Culture 1:3,000,000 based on the known or probable outcrop of fossiliferous bedrock, was utilized for mapping purposes.

1.2 PREHISTORIC RESOURCES

An archaeological site inventory file is maintained by the Archaeological Survey of Alberta (Alberta Culture). This paper-based file consists of individual site records of sites found and reported upon by archaeologists working in the area. Site recording began with the Glenbow Foundation in 1956, continued with the University of Calgary in 1963, and after passage of the Alberta Historical Resources Act in 1973, became a responsibility of the Archaeological Survey of Alberta. All archaeological work in Alberta is carried out under Permit, a requirement of which is filing of site inventory forms.

The data base for the Oldman River Region study area consists of some 2000 sites, many of which were recorded by student archaeologists as part of thesis projects working out of the University of Calgary prior to passage of the Act. Regional surveys were undertaken by these persons of portions of the Milk River (Grasspointner 1980), Belly (Quigg 1974) and St. Mary River (Perry 1974). These data provide a relatively complete inventory of those archaeological sites in the areas covered, which were visible on the ground or exposed in road and stream cuts. Unrecorded buried sites which lacked any exposure exist in these areas.

The only "regional" studies in recent years have been of the Burmis-Lundbreck Corridor (Reeves 1974; Connolly and Gee 1975; Ronaghan 1985). Recording of other archaeological sites has resulted from random recording/reports, or studies required under the Historical Resources Act. The latter have been based primarily on linear developments outside of the city and towns -- highways, powerlines, pipelines and well sites; and proposed coal mines. Results of studies associated with the planned Oldman River Dam and proposed Milk River Dam are not included as neither are complete at this time.

On a regional level, the data base is both <u>extremely variable</u>, and <u>grossly underrepresen-</u> <u>tative</u> where the previously mentioned, river valley-oriented inventories have been carried out.

The Archaeological Survey of Alberta site files were searched. Those sites which appeared to be of at least regional significance were extracted and mapped, either individually or where the density is very high as a group. Because of the widely disparate and varying data base, these represent only a portion of sites of regional significance within the Oldman River Region.

1.3 HISTORIC RESOURCES


Historic site inventory searches were limited to a search of Alberta Culture's Historic Sites Service files in Edmonton. The inventory forms have not yet been ranked by significance or theme, and comprise an eclectic number of structures and sites. This inventory is most cursory. It is only a representative sample of historic sites in the Region. Four historic site inventories were also consulted. An inventory of NWMP outposts in southern Alberta (Gardner 1975) compiled in 1974, an inventory of Whiskey Posts in southern Alberta (Kennedy and Reeves 1984), the Fort Macleod-Porcupine Hills Preliminary Preservation Plan (Reeves 1985) and a survey of major historic ranches (Tatro 1974). All deal with regionally/nationally important historic period sites and, in the case of the NWMP and Whiskey Posts, are comprehensive in both field inventory, archival searches and site assessment.

26 Chillian — 27

(17) Sile (1.1.1.) Mich. 2010 (1.1.1.1.)

2.0 OVERVIEW

- 2.1 The Fossil Record
- 2.2 Native History
- 2.3 White History
 - 2.3.1 Whoop-up Country
 - 2.3.2 The Ranching Frontier
 - 2.3.3 Agriculture, Irrigation and Other Industries



2.0 OVERVIEW

2.1 THE FOSSIL RECORD

Fossils in the Oldman River Region consist of the remains of plants and animals dating from more than 120,000,000 to less than 10,000 years in age. Shells, corals and other marine fossils of Paleozoic and more recent age occur in the limestone formations of the Front Ranges of the Rocky Mountains. Fresh water and marine fossils of Late Cretaceous Age (ca. 60,000,000 years ago) are in the Foothills and Plains to the east. Bears Paw shale along the St. Mary River, near Magrath, is an important collecting locale for marine invertebrates -- "ammonites". Scattered dinosaur fossils occur in some of these beds. No major dinosaur collecting locales occur within the Region, although some very significant finds have been made - for example, a <u>Tyrannosaurus</u> rex from the Oldman River north of Cowley. Just slightly later in time is the Paleocene-aged Porcupine Hills formation which contains rare fossils of small mammals.

The most recent fossils date to the Ice Age and more recent times -- mammoth, horse, camel and bison, which occur in gravel terrace fills along the river valleys. They date as recently as 10,000 years ago. Few finds have been made in the area. More recent fossils consist of bone beds, "natural traps" in springs and wetlands where various mammals died.

2.2 NATIVE HISTORY

The Oldman River Region encompasses the Alberta Plains, Foothills and Front Ranges of the Rocky Mountains. Our mild winter climate made it a favored wintering range for Plains and Mountain bison, which, combined with high overall productivity, resulted in a large wintering native population, represented in most recent times by the Peigan on the Plains and the Kootenay in the Mountains. Prehistoric sites, some dating back 12,000 years in age, are extremely common, reflecting the significance of the region as a settlement locale. The region has the highest site density in Alberta. Campsites situated on terraces in sheltered stream valleys, as well as on the prairie level, are very common. Many contain stone tipi rings, used to hold down the tipi. Bison kills, "pounds" where the animals were trapped in a corral, or jumps where they were run off a cliff occur; Head-Smashed-In is a site of world significance. Rare ceremonial/religious sites, stone "medicine wheels", cairns, and other features of stone occur, as do pictographs and petroglyphs. Writing-On-Stone, for example, is of international significance.

Sites are not uniformly distributed over the landscape. Many occur in certain locales, generally where tributary streams join the main valley or special areas, for example the Little Bow-Oldman or Milk River, Writing-On-Stone and Crowsnest Pass areas. Crowsnest is of international significance. Highland areas characterized by diverse terrain, the Milk River Ridge for example, also contain a significantly large number of sites, even though very few have ever been recorded.

The Region straddles the "Ice Free Corridor" of the Eastern Slopes, a route along which man may first have migrated into the new world some 30,000 or more years ago. Evidence of these Early peoples may someday be found in deeply buried sites covered by later glacial ice or lakes, as in caves and rock shelters. The first recognized people are those known as "Clovis" who, armed with spears, hunted mammoths and other large animals during the closing centuries of the last Ice Age. Surface finds of their distinctive spear points have been found in a number of locales. Following Clovis were a series of spear hunting cultures, one of whom known as Cody dates ca., 8500-7500 years. They were the first highly specialized bison hunters of the Plains and occupied the lands during a time when the climate, while droughtier than today, resulted in expanded grasslands and bison herds. A significant site of their culture lies in the M.D. of Taber, near Chin Coulee. A sudden climatic reversal occurred around 8500 years ago and Cody disappeared. They were too specialized. An older culture present in the mountains replaced them.

Around 7500 years ago the climate again became droughtier. A new bison hunting culture known as Mummy Cave appeared, utilizing the throwing spear. They occupied both the Plains and Mountains until 5000 years ago, when the climate again reversed itself. Their culture underwent considerable change as new peoples -- known as "McKean" spread out from the Colorado Rockies, occupying the plains but not the mountains. There the older people persisted. One thousand (1000 B.C.) marks a major change in the prehistoric settlement patterns and population in the area. At this time the bison hunting culture reached its historic form. Sites from then on are more common, camps and settlement more intensive than before.

Cultures continued to change through time. Around A.D. 100 the bow and arrow appears, associated with a culture known as Avonlea which obtained the weapon from people in the Interior of B.C. Pottery from the east also appears at this time. These people -- the ancestors of the Kootenay and Peigan, were superb bison hunters and technologists, producing the best stone work in 8000 years. Around 1000 years ago their culture changed to that characterizing the prehistoric Peigan and Kootenay, both distinct in character and location.

2.3 WHITE HISTORY

2.3.1 Whoop-up Country

Although not a vitally productive area within the scope of the western fur trade, the southern Alberta Plains were absorbed into the control of more rapacious commercial enterprises, such as the gold explorations, the Whiskey trade, and the Fort Benton merchant interests. This period of Alberta's history witnessed the debauchery and dissolution of the native population through whiskey and rivalry, and saw the near-complete extinction of the once vast bison herds for the hides which comprised the currency of Whoop-up country trade.

Confederation in 1867 and the desire to connect the crown colonies of the Pacific coast with Upper and Lower Canada necessitated a revised attitude towards the vast Northwest, which had, during earlier scientific expeditions, been described as a dry, infertile area not suitable for settlement. Its potential for natural resource development to supply the markets of eastern Canada was tremendous. The transcontinental railway, a major undertaking of the early 1880s, brought a new focus to the undeveloped lands of the Northwest. The railway required settlement and industry to create western markets with transportation needs, and coal to fuel its engines. Much of the early agrarian settlement of southern Alberta was due to the concerted colonizing efforts of both the Canadian Pacific Railway, the Alberta Railway and Irrigation Co. and other interests of the Galt family and their arrangements with the Mormon Church.

2.3.2 The Ranching Frontier

For 25 years before the entrenchment of farming as the mainstay of early Alberta economy, the foothills and short grass plains were the domain of the great ranches, which formed a unique and significant stage in the development and settlement of the Canadian west.

In 1881, the government passed an order-in-council which made it possible for one man or company to lease up to 100,000 acres at one cent per acre per year. This enabled the foundation of the famed bonanza ranches, many of which were situated within the Oldman River Region. The second Cochrane Ranch, located in the M.D. of Cardston, was the first large scale ranching entity. Other well-known big ranches include the Alberta, Oxley and Walrond. By 1904, the attitude of the Canadian Government began to change towards the west. In seeking to fulfill its vision of a settled, industrial west, it encouraged the taking up of lands for farming purposes. Farming, fencing and railway branch line construction were in direct conflict with the open range procedures used by the large ranches, and a bitter struggle to preserve cattlemen's interests ensued. The severe winter of 1906-1907 in which thousands of head of cattle were lost can be seen as the death blow to the era of big ranches in Alberta. The open range was abandoned in favour of isolated semi-arid areas, and mixed farming was dropped in favour of cash grain farming.

2.3.3 Agriculture, Irrigation and Other Industries

By the conclusion of the large ranching era, the major population centers in southern Alberta had been established, with Lethbridge as the major trade and service center. The foothills remained largely a ranching area while the prairie lands were quickly taken up by homesteaders for farming purposes, encouraged by the construction of branch lines by Alberta Railway and Irrigation Company, which actively encouraged colonization of its railway land grants. The Alberta Railway and Irrigation Company, working with the Mormon Church, was instrumental in establishing the St. Mary's Irrigation System. It was the greatest incentive to attract settlers to the drier shortgrass prairies.


St. Mary's was the first large-scale works in the province. Many of the workings associated with these and other early irrigation systems are now gone (e.g. the Lethbridge Northern). Some structures such as the Kimball Headworks remain. (A systematic inventory of these remains to be done.)

Accompanying settlement and farming were the vital resource exploitation industries such as coal mining (on both an individual, farm-related level, and company organized level), lumbering, quarrying, and later the oil and gas industries, which were intricately involved in development of the area. The Shell Waterton sour gas field is of international renown. The Crowsnest Pass coal fields are of national significance.

in a state of a data and the second state of the

3.0 SIGNIFICANT ARCHAEOLOGICAL SITES

- 3.1 Prehistoric Campsites
- 3.2 Bison Kills
- 3.3 Tipi Ring Sites
- 3.4 "Spiritual" Stone Features
 - 3.4.1 Cairns
 - 3.4.2 Stone Mosaics, "Boulder Pavements" and Effigies
 - 3.4.3 Medicine Wheels
- 3.5 Rock Art Sites
- 3.6 Priority Areas
- 3.7 Recommendations



3.0 SIGNIFICANT ARCHAEOLOGICAL SITES

The artifacts prehistoric peoples left behind, the structures they made and the locales or "sites" they utilized are all part of a larger regionally oriented land use pattern. It can be broken into various themes relating to man's use of the land.

3.1 PREHISTORIC CAMPSITES

<u>Prehistoric campsites</u> are the focal point of Native peoples' activities. Their contents vary depending upon the site location, activities that went on, the number of people who used the site, at what season, the age of the site, the culture that used it, and whether it was a favored locale reoccupied through time.

A campsite may be a very large and repeatedly occupied site, generally located in a stream or river bottoms. Alternatively, it may be a small site representing a one time occupation, often situated on the prairie overlooking a stream or around a small slough. A campsite may be an integral part of a bison kill, to which the carcasses were hauled for processing. The site may contain a wide variety of tools, fire cracked rock from cooking fires, and various cultural features, hearths, storage pits and the like.

Campsites are by far the most common site of potential regional significance in the Oldman River Region (as compared to isolated, lost or discarded artifacts which occur all over the land-scape). Many of the prairie camps in plowed fields represent former tipi ring sites. The majority of campsites of regional significance are stream valley camps. These include major campsites at the junction of the Little Bow and Oldman (the Ross Site - a designated Provincial Historic Resource) and in the valleys of the St. Mary, Belly, Crowsnest and Milk. While some on small streams may date back as early as 10,000 years, most are relatively recent, dating within the last 5000 years. Most of the earlier alluvial fills in the valleys eroded out between 7000 and 5000 years ago.

3.2 **BISON KILLS**

Bison kills consist of the remains of a number of animals which were captured by use of cooperative group hunting, driving and trapping techniques.

The kill may be a <u>single event</u> - only five or so animals, trapped in a snow drift, pond, or bog - represented by scattered butchered bones, appearing as a "bone bed" with few if any tools left behind. In contrast are large bison kills, characterized by thick bone beds of many animals taken in a single drive or repeated drives through the fall/winter/spring, over one or a number of years.

The numbers and kinds of stone tools found in a kill vary considerably depending on the intensity, repetitiveness, the kind of kill, and the activities which went on. Processing and meat stripping may occur on site, or the quarters and sides butchered out and removed to a nearby processing camp.

Bison kills are divided into a variety of "types" based on the kind of trap employed.

- **Jumps** where the animals were jumped over a cliff usually 8-10 m high, and maimed or killed in the fall. These sites are often large, complex and repeatedly used. They are of provincial significance.
- **Pounds** where the animals were driven into a "corral" constructed below a hill, or in a valley where the animals would not see the entrance until upon it. These sites are often relatively large and repeatedly used and of regional or provincial significance.

- **Surrounds** where the animals were surrounded by encircling a small herd with a wall of hand-held hides and killing the animals as they milled about. This technique was often used on the open plains. Most are single events. They vary in their significance.
- **Natural Traps** where the animals were driven into box canyons, snow drifts, steep sided arroyos, springs, seeps, bogs, lakes, rivers, or onto ice in winter. The natural features served as the trap. Some of these sites, particularly where a small number of animals were taken, are difficult to differentiate from ambush/confrontation hunting at water holes and fords. Most of these kills are small single events. They vary in significance depending upon size, age, preservation etc. Old sites are rare and provincially significant.

Associated with the kills, particularly the pounds and jumps, are <u>processing campsites</u>, and <u>gathering basins</u>. The <u>processing camps</u> are generally found immediately adjacent to the kill. Here the bison carcasses were taken and processed into stripped and dried meat and various cuts for immediate consumption, robes, tipi hides, leather, sinew, horn and bone tools, hoof glue, tallow and fat for lamps, etc. A <u>processing camp</u> is characterized by large quantities of butchered bone, fire cracked rock, bone boiling, pits, hearths, and a limited variety and number of stone tools. Activities were directed towards processing the animals and their products for use at other times.

<u>Processing camps</u> associate with the large fall/winter/spring kills used when the bison were in their wintering and calving range. At other seasons, including midwinter, when large drives were not possible because of the dispersal of the herds, the pattern is one of small drives (e.g. snow drift kills), butchering on site, meat stripping and return of the meat to a midwinter <u>base campsite</u>, which is characterized by limited amounts of butchered bone, a variety of small tools related to maintenance activities -- hide, tools, clothing, etc., as well as hearths and other habitation features.

Large processing and base campsites, while they vary in significance depending on age, preservation, artifact yield, content, etc. are generally of regional significance.

<u>Gathering basins</u> are the areas from which the bison were gathered and driven toward the kill. They may contain drive lanes, marked by lines of stone piles or cairns through which the bison were driven. Few exist because of agricultural activities. All are of <u>regional</u> or <u>provincial</u> significance.

A number of bison kills have been recorded in the Oldman River Region, including major bison jumps: the Head-Smashed-In Provincial Historic Resource Site and World Heritage; the Pincher Creek Jump and the Shafer Jump on Beaver Creek in the Porcupine Hills. These are some of the major jumps in the province; their distribution centers around the Porcupine Hills. The Oldman-Southern Porcupine Hills has the highest bison jump density in Alberta, and possibly the world.

In addition there are many smaller bison kills and traps, some of which are exposed and preserved. Others lie buried below ground. Many have been lost over the years in the stream valleys through lateral stream erosion. Consequently they are now uncommon and are regionally significant sites.

3.3 TIPI RING SITES

Tipi ring sites are campsites with stone rings which range from 2-8 m in diameter and were used to hold down tipi covers. Hearths often occur within and various stone features outside -- small cairns or "rock piles".

The tipi ring sites within the Oldman River Region occur in the Plains and Foothills. They are not found in the forested mountains and foothills valleys. They range in size from small clusters of three to five rings, for example, in the Milk River Ridge overlooking the Milk River to sites of over 100 rings on the Oldman and Milk Rivers. In the larger more complex sites, other stone constructions -- large cairns, medicine wheels, rocklines and effigies -- occur.

The smaller sites generally represent a single encampment of a group of related families, while the large ones represent both "tribal gatherings" as well as repeated use of a favorite camping locale. The large complex sites are "rare". They occur both on the Oldman and Milk Rivers. Some are of regional and provincial significance.

3.4 "SPIRITUAL" STONE FEATURES

A number of stone structures exist, most of which are spiritual constructions associated with religious activities. Those present in the Oldman River Region include:

3.4.1 Cairns

Large cairns, up to 4 m in diameter and 1 m high, may represent burial cairns, constructions associated with religious activities, or "trail shrines". Constructed as early as 5500 years ago, their original purpose is lost, but they were apparently revered as a "holy" place, with offerings left on and in it as recently as 100 years ago. Large cairns are very rare, as many have been destroyed. Some appear to have been reused as farmers' rock piles for rocks pulled from plowed fields. They are of provincial significance.

3.4.2 Stone Mosaics, "Boulder Pavements" and Effigies

Geometric or abstract designs, stylized human and animal figures or symbols have been found constructed from boulders and cobbles. Some tell stories and were used to record events as recently as the 1870s by the Blackfoot. They are uncommon and may occur as an isolated site or part of a larger complex. All are of regional or provincial significance.

3.4.3 Medicine Wheels

Medicine wheels, large stone circles with spokes radiating out to the rim from a central cairn, are rare features, often found on prominent hill tops, or as part of large stone features sites. They vary considerably in their size and complexity. Some were initially built as early as 5500 years ago. They are of provincial significance. Two sites were recorded in this inventory, one on the Oldman, west of Monarch, and the well known Sundial Butte.

3.5 ROCK ART SITES

Rock art sites in the Oldman River Region consist of pictographs -- sites characterized by painted designs, located on sandstone outcrops or glacial erratics and petroglyphs -- carved or incised designs. The sites are rare and of <u>provincial</u> significance. Those recorded include the Writing-On-Stone, a designated Provincial Historic Resource, and glacial erratics in the M.D. of Willow Creek.

3.6 PRIORITY AREAS

The Oldman River Region, as based on the present incomplete inventory data, contains both individual prehistoric sites of regional and provincial value, as well as provincially significant settlement areas. The latter include the Crowsnest Pass, Oldman, Milk, Belly and St. Mary, where particularly high densities of prehistoric sites have been found and the Milk River Ridge which lacks any regional archaeological surveys.

3.7 RECOMMENDATIONS

The Oldman River Region contains a significant set of prehistoric sites of interest to both the scientific community and general public. General policies and guidelines should be developed to maximize the conservation of these sites for their eventual study and interpretation to the public.

Prehistoric sites vary considerably in value, and only those of outstanding value merit avoidance and preservation when in conflict with planned development. While most impacts can be mitigated by detailed archaeological studies, these are of considerable cost to the developer, and the physical site is still lost. Often sites can be avoided if their presence and value are known early in the planning process and if effective mechanisms can be established on a regional and municipal level to maximize on site conservation through early inventory and identification of sites and their incorporation in parks, recreational areas, and environmental municipal reserves.

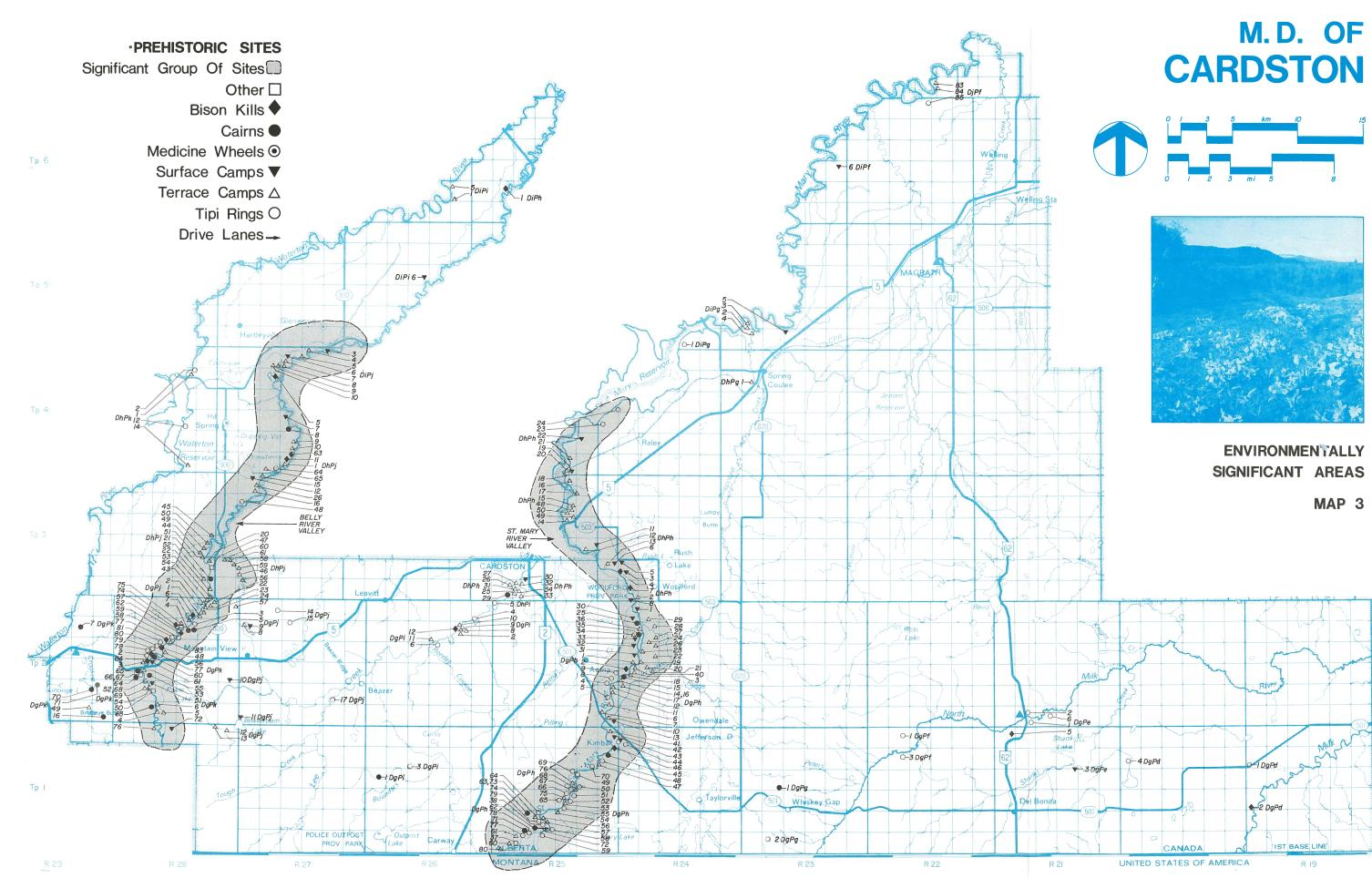
Municipal planning documents should address these concerns, and by-laws be considered to provide zoning mechanisms which will enhance both the conservation of archaeological sites in place, minimize potential conflicts with planned development and impact, both in terms of loss of the significant prehistoric sites and costs to mitigate these impacts, as may be required by the Alberta Historical Resources Act.

Inventories should be made to provide a data base which can be used early in the planning process, minimizing potential conflicts later in development. This is particularly important for all areas associated with stream valleys -- the focal prehistoric settlement locales.


Prehistoric settlement focuses on the river and stream valleys and flood plains which are also the focus of settlement today. Gravel extraction and house sites, for example, are often the locations of campsites, tipi rings, and ceremonial stone features. Opportunities exist to develop both general management plans and guidelines for known and potential archaeological sites within these areas -- sites which may be adversely affected by planned development, as well as direct control where development permits are required from the municipality for a planned development.

At a municipal level agricultural activities are the major source of impact and loss of prehistoric sites on a regional level. While little or no opportunity exists under existing legislation to control these activities, systematic inventories should be made of the unbroken grazing and range lands extant in the Oldman River Region to ensure stone feature sites in these areas are documented and those of particular significance studied, in the event that changing agricultural land use practices may eventually destroy them.

Map 3 shows the locations of Prehistoric Sites in the Municipal District of Cardston. A detailed guide to this inventory of Archaeological Sites is provided in Tables 1-12.



-



TAI	BLE 1	
ARCHAEOLOGICAL	SITES -	CARDSTON

REGISTRATION NUMBER	CA TR	MP PR	BISO Trap	N KILL Jump	ТР			TURI PG	SI	Comments
DgPd-1					x				н	
DgPd-2				Х					Н	
DgPd-4					X				М	
DgPe-1					X				L	
DgPe-2					X				М	
DgPe-3		X							L	
DgPe-5				Х					Н	
DgPe-6					X				L	
DgPf-1					Х				 L	· · · · · · · · · · · · · · · · · · ·
DgPf-3					X				L	
DgPg-1						Х			 Н	
DgPg-2					×				М	
DgPh-1	X								Н	
DgPh-2				Х					 L	
DgPh-3	X								Н	
DgPh-4					X				М	
DgPh-5					X				L	
DgPh-6	Х								 L	
DgPh-7	X								L	
DgPh-8					X				М	
DgPh-9		1			X				М	

TR – Terrace PR – Prairie

TP – Tipi Rings

CN - Cairn

- EF Effigy
- WH Wheel
- CA Cairn Alignment
- PG Pictographs
- SI Significance

TABLE 2

ARCHAEOLOGICAL SITES - CARDSTON

REGISTRATION NUMBER	CA TR	MP PR	BISO Trap	N KILL Jump	ТР			NE I WH		S Other	SI	Comments
DgPh-10	х			~	4		1				M	
DgPh-11	Х										М	
DgPh-12	Х										L	
DgPh-13		Х			1						L	
DgPh-14	Х										н	
DgPh-15						Х				-	М	
DgPh-16	Х										М	
DgPh-17	Х										М	· 3.
DgPh-18	Х										М	
DgPh-19	Х										М	
DgPh-20	Х								-		L	
DgPh-21	Х										М	
DgPh-22	Х										м	
DgPh-23	Х							-	942		L	
DgPh-24	Х								-	-	м	р. н. С. С. С
DgPh-25						Х			-		L	
DgPh-26	Х										M	
DgPh-27	Х										м	
DgPh-28	Х										Ļ	
DgPh-29	Х										м	
DgPh-30		Х									L	
DgPh-31		X									L	

TR – Terrace PR – Prairie

TP – Tipi Rings

CN - Cairn

EF – Effigy

WH - Wheel

- CA Cairn Alignment
- PG Pictographs
- SI Significance

 TABLE 3

 ARCHAEOLOGICAL SITES — CARDSTON

REGISTRATION NUMBER	C/ TR	MP PR	BISO Trap	N KILL Jump	тр			NE I WH		TURE PG	S Other	SI	Comments
DgPh-32		X										L	
 DgPh-33		X										L	
DgPh-34	Х											L	
DgPh-35					3	X						U	· · · · · · · · · · · · · · · · · · ·
DgPh-36	Х											L	
DgPh-37					Х				-			М	
DgPh-38					X	1						L	
DgPh-40	Х											М	
DgPh-41	Х											L	
DgPh-42		X										L	(
DgPh-43		Х										L	
DgPh-44					X							М	
DgPh-45						Х						L	
DgPh-46				Х								М	
DgPh-47	X											L	
DgPh-48					Х							М	
DgPh-49					X							М	
DgPh-50					X							М	
DgPh-51					X							М	
DgPh-52					X							М	
DgPh-53	Х											L	
DgPh-54	Х						-					L	

TR – Terrace PR – Prairie

CN - Cairn

CA – Cairn Alignment

PG - Pictographs

- TP Tipi Rings
- EF Effigy WH – Wheel
- SI Significance

TABLE 4

ARCHAEOLOGICAL SITES - CARDSTON

REGISTRATION NUMBER	CA TR	MP PR	BISO Trap	N KILL Jump	ТР		NE WH	FURE PG	S Other	SI	Comments
DgPh-55				у. У	Х			-		м	
DgPh-56	×									L	
DgPh-57	X	-		1		-				L	
DgPh-58	1 2				Х					L	
DgPh-59				_	Х					L	
DgPh-60	Х					-		-		L	
DgPh-61	Х									Ľ	
DgPh-62						X				М	
DgPh-63	Х									М	
DgPh-64					Х					М	
DgPh-65					Х					L	
DgPh-66			-		Х					L	
DgPh-67			-		Х					М	
DgPh-68	×		-							М	
DgPh-69				-	Х					L	
DgPh-70					Х					М	
DgPh-71						Х		×		L	
DgPh-72	2			1					Х	L	DLS
DgPh-73	Х			0						М	
DgPh-74						Х				L	
DgPh-75	Х									L	
DgPh-76	Х									L	

TR – Terrace PR – Prairie

TP - Tipi Rings

CN - Cairn

EF – Effigy

WH - Wheel

- CA Cairn Alignment
- PG Pictographs
- SI Significance

TAI	BLE 5	
ARCHAEOLOGICAL	SITES	 CARDSTON

REGISTRATION NUMBER	CA TR	MP PR	BISOI Trap	N KILL Jump	ТР			NE WH		TURE PG	S Other	SI	Comments
DgPh-77		-			×					Ψ.		L	
DgPh-78				_	X							L	
DgPh-79			_		X							L	
DgPh-80	Х											U	
DgPi-1						Х	-					U	
DgPi-2	Х											Μ	
DgPi-3		-			Х				-			L -	
DgPi-4				—	Х				-			L	
DgPi-5				12	Х				-			L	
DgPi-6					Х							L	
DgPi-8	Х											Н	
DgPi-9	Х										-	L	
DgPi-10	Х						-					L	
DgPi-11	Х											L	
DgPi-12		-		Х								М	
DgPj-1	Х											U	
DgPj-2	Х			-						-		U	
DgPj-3					Х							L	
DgPj-4						Х						U	
DgPj-5						Х						U	
DgPj-6			_	X								L	
DgPj-7	Х	-	-									М	

TR – Terrace PR – Prairie

TP – Tipi Rings

-

CN – Cairn EF – Effigy

WH - Wheel

- CA Cairn Alignment
- PG Pictographs
- SI Significance

 TABLE 6

 ARCHAEOLOGICAL SITES — CARDSTON

.

REGISTRATION NUMBER	CA TR	MP PR	BISO Trap	N KILL	ТР			NE WH		TURE PG	S Other	SI	Comments
DgPj-8	×						-,					L	
DgPj-9		X		ж Т					-			L .	
DgPj-10		Х		-								М	
DgPj-11		Х						·				М	
DgPj-12	Х	_							-			L	
DgPj-13	Х	-								-		L	
DgPj-14					X				r			L	
DgPj-15		. · ·		-	Х						-	Н	
DgPj-17					Х	-						L	
DgPk-1	X						-					U	-
DgPk-2	-		-		Х							L	
DgPk-3	Х											L	
DgPk-4	Х	-										U	
DgPk-5	Х											U	ν.
DgPk-6	Х			-								U	
DgPk-7						X						U	
DgPk-48		-		-		X		-				L	
DgPk-49	Х	-										L	
DgPk-50					Х					л.,		М	,,
DgPk-51		. X										L	
DgPk-52	Х				-					-	2	L	
DgPk-53	-	-				Х	-	-				L	

TR – Terrace PR – Prairie

TP - Tipi Rings

CN - Cairn

EF – Effigy

- WH Wheel
- CA Cairn Alignment
- PG Pictographs
- SI Significance

TABLE 7 ARCHAEOLOGICAL SITES — CARDSTON

REGISTRATION NUMBER	CA TR	MP PR	BISON Trap	I KILL Jump	ТР	CN	STO EF	NE WH	FEA ⁻ CA	TURE PG	S Other	SI	Comments
DgPk-54	Х											L	
DgPk-55	Х											L	
DgPk-56	Х											L	
DgPk-57	×										X	U	Depression
DgPk-58		-			X							M	
DgPk-59			-		X	-						L	
DgPk-60						Х			1			L	
DgPk-61		Х										N	* p. '
DgPk-62				Х					-	-		Н	
DgPk-63						X	-					L	
DgPk-64						X			1.0			L	
DgPk-65						Х						L	
DgPk-66					Х							L	
DgPk-67	I				Х							L	
DgPk-68					Х							L	
DgPk-69					Х				-			L	
DgPk-70		_				Х						Н	
DgPk-72		Х										L	
DgPk-74				X								н	
DgPk-75	Х	-	-									н	
DgPk-76	Х	8										м	
DgPk-77				Х	2				-			н	

TR – Terrace PR – Prairie

TP – Tipi Rings

CN – Cairn EF – Effigy

WH - Wheel

- CA Cairn Alignment
- PG Pictographs
- SI Significance

TABLE 8

ARCHAEOLOGICAL SITES - CARDSTON

REGISTRATION NUMBER	CAMP TR PR		BISON KILL Trap Jump		STONE F				FEATURES		SI	Comments	
DgPk-78					X				1			L	
DgPk-79					X			_				L	
DgPk-80					X							L	11 - g
DgPk-81					X	-					-	L	
DgPk-82			-	Х								U	
DgPk-83	Х											М	
DgPk-84	· •			Х								L	
DhPg-1	Х											М	
DhPh-1		Х										М	
DhPh-2	Х								-			L	
DhPh-3		Х							10			Н	
DhPh-4				Х		1				-		L	
DhPh-5		Х				1.	U.					L	
DhPh-6		Х										L	
DhPh-7				Х								М	
DhPh-8		×					2					М	
DhPh-12	Х										×	L	
DhPh-13	Х											L	
DhPh-14	Х											М	
DhPh-15	Х											L	
DhPh-16	Х											L	
DhPh-17	Х		3									М	

TR – Terrace PR – Prairie CN – Cairn EF – Effigy

WH - Wheel

CA - Cairn Alignment

u

- PG Pictographs
- SI Significance

PR – Prairie TP – Tipi Rings

TAE	BLE 9	
ARCHAEOLOGICAL	SITES -	CARDSTON

REGISTRATION NUMBER	CA TR	MP PR	BISOI Trap	N KILL Jump	ТР	STONE FEATURES			 SI	Comments		
DhPh-18	X			-0							 	
 DhPh-19		x									L	· · · · · · · · · · · · · · · · · · ·
DhPh-20	x		-								L	
DhPh-21	x					-					 L	
 DhPh-22		x									 L	
DhPh-23					x						 L	
DhPh-24					x						M	
DhPh-25	x										M	
DhPh-26	X										L	
DhPh-27	x										M	
DhPh-28	×										M	
DhPh-29						x					L	
DhPh-30		x	_							-	L	
DhPh-31	X						-				L	
DhPh-32	x								-		L	
 DhPh-33	-					X	-				L	
DhPh-34	X										 M	
DhPh-48	X										L	ARL
DhPh-49	X	-	_								 L	ARL
DhPh-50	X										 	ARL
DhPj-1	X										- H	
 DhPj-7	X	•.					1		-		 L	

TR – Terrace PR – Prairie

TP – Tipi Rings

CN – Cairn EF – Effigy

WH - Wheel

- CA Cairn Alignment
- PG Pictographs
- SI Significance

TABLE 10

ARCHAEOLOGICAL SITES - CARDSTON

REGISTRATION NUMBER	CA TR	MP PR	BISO Trap	N KILL Jump	ТР		NE WH	PG	S Other	SI	Comments
DhPj-8	x				-					М	
DhPj-9	Х									N	
DhPj-10	Х									М	
DhPj-11				X						Н	
DhPj-12		Х								U	
DhPj-15	Х			1						L	
DhPj-16	Х				·					L	
DhPj-20	Х					-				L	
DhPj-21						X				L	
DhPj-22	Х									М	
DhPj-23	Х									L	
DhPj-24	Х									М	
DhPj-25	Х									L	
DhPj-26	Х									L	
DhPj-43	Х									М	
DhPj-44	Х									L	
DhPj-45	Х									L	
DhPj-47					Х					L	
DhPj-48					X					М	
DhPj-50	X									М	
DhPj-51	Х									М	
DhPj-52	X	1								Н	

TR – Terrace PR – Prairie CN – Cairn

WH - Wheel

CA - Cairn Alignment

PG - Pictographs

SI - Significance

TP – Tipi Rings

EF – Effigy

REGISTRATION	BISON	N KILL		ļ	сто	NE F	EA	TURE	s				
NUMBER	CA TR	PR	Trap	Jump	ТР			₩Н			Other	SI	Comments
DhPj-53	×											L	
DhPj-54	X											L	
DhPj-55						Х						L	
DhPj-57	Х											L	
DhPj-58	Х									-		М	
DhPj-59	X											L	
DhPj-60	Х											L	
DhPj-61	X											L	
DhPj-62	X											U	
DhPj-63				Х								Н	
DhPj-64					Х							L	
DhPj-65	X											L	,
DhPk-1	X			_								L	
DhPk-2					X						-	Н	
DhPk-12					X							L	
DhPk-14	X											L	
DiPf-6		X						× .			Х	N	Vickers Burial
DiPg-1					Х							L	
DiPg-2	X											L	
DiPg-3	X											М	
DiPg-4	X											L	
DiPh-1				Х								н	

TABLE 11ARCHAEOLOGICAL SITES — CARDSTON

TR – Terrace PR – Prairie

- CN Cairn
- CA Cairn Alignment
- PG Pictographs
- SI Significance

- TP Tipi Rings
- EF Effigy
- WH Wheel

TABLE 12

ARCHAEOLOGICAL SITES - CARDSTON


REGISTRATION NUMBER	CA TR	MP PR	BISO Trap	N KILL Jump	ТР					FURE PG	SI	Comments
DiPi-1	x										Н	
DiPi-5	×										 Н	
DiPj-3		X									 N	
DiPj-4	X					-					М	
DiPj-5	Х								-		L	
DiPj-6		X									L	
DiPj-7	X										М	
DiPj-8	X			×.		_					М	
DiPj-9	X								-		L	
DiPj-10	X										L	
DjPf-83	Х		-					а. 1			Н	
DjPf-84	. X 1				_	-					L	
DjPf-85			11 T		X		- <i>2</i> -				L	

TR – Terrace	CN	_	Cairn	CA	-	Cairn Alignment
PR – Prairie	EF	-	Effigy	PG	_	Pictographs
TP – Tipi Rings	WH	-	Wheel	SI	يت. اترو	Significance

Ц

4.0 SIGNIFICANT HISTORIC SITES

- 4.1 Theme: Fur Trade
- 4.2 Theme: Transition from a Nomadic Economy Subtheme: Missions
- 4.3 Subtheme: The Maintenance of Law and Order
- 4.4 Theme: Ranching Subtheme: Ranching as the Basis of the Southern Alberta Economy
- 4.5 Theme: Settlement
- 4.6 Theme: Resource Development
- 4.7 Priority Areas
- 4.8 Recommendations



4.0 SIGNIFICANT HISTORIC SITES

In an attempt to deal in a systematic fashion with a burgeoning quantity of data on the province's historic resources, with the intent to provide for their protection and commemoration, an Alberta Culture Task Force produced the Master Plan, Prehistoric and Historic Resources in 1980. The Plan is organized thematically on an event/date pattern, and attempts to incorporate the major themes of relevance to Alberta history. We have employed the Historic Sites Service structure for the Oldman River study, since it highlights the significant themes and events occurring in the study area. Historic Sites Service identifies 1925 as a general cut-off date for its inventory. We extend this date another 15-20 years (i.e. World War II), should a site represent a unique or first occurrence in a region, even though the represented activity has taken place elsewhere at an earlier date.

4.1 THEME: FUR TRADE

The southern short grass areas of the northwest, in what eventually became the Province of Alberta, were not directly involved in the fur trade ventures so active in the north. This was due largely to two reasons: the rapid depletion of the limited fur resources along southern waterways, and the hostile nature of the Blackfoot towards both whites and other native groups. This situation accounted for the eventual closure of most forts established in the south.

In 1832, the Hudson's Bay Company established Peigan Post on the Bow River to create a southern terminus with which to compete against James Kipp's successful trading post on the Marias River. Peigan Post was to replace Rocky Mountain House as the focal point of trade with the Peigans, but as the latter were unable to reach the post after their defeat by the Peigan, trade was poor. The Post was abandoned in 1834 in favour of reopening Rocky Mountain House, which was maintained until 1875, at which point a Hudson's Bay Company post was erected on the east side of the Bow, opposite the Northwest Mounted Police Fort Calgary.

The fur trade is very poorly represented by sites in the Oldman River Region, as most related thematic resources are trails, historic viewpoints or temporary camp spots at which few physical remains exist.

4.2 THEME: TRANSITIONS FROM A NOMADIC ECONOMY

SUBTHEME: MISSIONS

The proselytizing efforts of Roman Catholic, Methodist and Anglican missionaries in the mid to late nineteenth century wrought profound changes upon native culture and economy. Much of the pioneering missionary work involved itinerant travel to the widely dispersed native peoples, although a few small but important missions had been established throughout the province in order to provide the native community with a sound Christian education. The Roman Catholic mission at Lac St. Anne, the Methodist mission at Victoria and the Anglican mission of St. Savior's at Dunvegan are examples of the religious commitment to effecting a permanent change to the nomadic way of life. Within the Oldman River Region are the first missions to be established on or adjacent to the Peigan and Blood reserves.

4.3 SUBTHEME: THE MAINTENANCE OF LAW AND ORDER

The incorporation of liquor into native lifeways, the ravages of disease, loss of the buffalo and the incursion of the white man onto native lands proved disastrous to maintenance of Indian culture. In an attempt to deal with the dislocated native group, the Canadian government initiated the Treaty system which concentrated the native peoples on reserves. Schools were established to train the Indians in sedentary farming practices. Industrial schools were built on and off the reserves, to which children would be sent, thus further severing them from traditional ways and beliefs. The administration of treaty signings and the enforcement of law and order not only on the reserves but throughout Alberta was the responsibility of the Northwest Mounted Police, one of the most important components in the growth and development of the Canadian Northwest. The Northwest Mounted Police were formed in 1873 in response to fears regarding a potential Indian and Metis uprising across the west. This potential situation had arisen from years of degenerate, corrupt dealings with the Indians by the whiskey traders, who plied the former with liquor in return for hides and furs. The whiskey traders operated from strategically located posts across Southern Alberta. The most significant of these posts lie within the study area -- e.g. Fort Whoop-up, Standoff and Kipp. They are provincially significant.

The numerous and varied responsibilities handled by the Northwest Mounted Police were carried out through an efficient hierarchical administrative network comprised in descending order of Divisional Headquarters, District Headquarters, Subdistrict Headquarters, local detachments and horseback patrols ("Flying Patrol"). Some of the outposts in the study area are St. Mary, Standoff and Writing-On-Stone. They are provincially significant.

4.4 THEME: RANCHING

SUBTHEME: RANCHING AS THE BASIS OF THE SOUTHERN ALBERTA ECONOMY

By 1879, the near extinction of the buffalo had reduced the native population to starvation. Thus, nucleus breeding herds were established by the Federal Government at Fort Macleod and Calgary to provide beef for the Indian Reserves. This new incentive to an ensured market, combined with the stability and security afforded by the presence of the Northwest Mounted Police, who had arrived in southern Alberta in 1874, ensured the successful growth and development of ranching in southern Alberta. The Northwest Mounted Police played a vital role in the Alberta ranching frontier. Many policemen turned rancher upon retiring from the force. Additionally, they formed the core social milieu of the Canadian ranching community, which gave it a distinctive Anglo-Canadian character, as differentiated from the American ranching frontier.

The "Bonanza Ranches" were quickly established in the 1880s, aided by the establishment of the "closed lease" form of land tenure, which allowed for huge tracts of grazing land. One man or company was allowed to lease up to 100,000 acres at one cent per year, according to an order-in-council passed by the federal government in 1881. The Cochrane, Alberta and Waldrond are some of the large ranches established at this time.

The days of the Bonanza Ranches were short-lived, for in 1896 the newly elected Laurier government cancelled the closed lease system. By 1904, the Canadian Government sought to fulfill its vision of a settled industrial west, and encouraged the taking up of lands for farming purposes. When the government also began to dispose of the region's water reservations, which had formerly been specially allotted to the ranching industry, the latter seriously began to wane. Other serious considerations, such as avid branch line construction which segmented the once open ranges, and competition from other countries in marketing of beef, saw an end to the Bonanza Ranches. Although ranching certainly played an important part in the Alberta economy after 1910, it never regained the status achieved during the days of the Bonanza Ranches. Smaller ranches relating to this theme occur thoughout the study area.

4.5 THEME: SETTLEMENT

With growing realization of the potential of the northwest, serious attempts were made in the 1880s and 1890s to settle the region and incorporate farming as a major activity. The era of rapid railway construction began at this time, and most prevalent at the turn of the century, considerably aided the influx of settlers to Alberta. The Northwest Coal and Navigation Railway had reached Lethbridge by 1883, the Calgary-Lethbridge line was completed in the 1890s, and the Crowsnest Branch in 1897.

24

Large colonization companies, some connected with the railways, were established. Irrigation companies, such as the Alberta Railway and Irrigation Company, also enticed settlers to drier, less arable portions of southern Alberta.

The nature of settlement in the late 19th and early 20th centuries, was largely in concentrated blocks along railway lines. Many of the settlers during this period had immigrated to southern Alberta in large numbers from the United Stated and tended to settle together in groups, a factor which fostered and maintained distinct ethnic communities within the province. The Mormon communities of the M.D. of Cardston are the most important example.

4.6 THEME: RESOURCE DEVELOPMENT

Once again, the railways were the vital catalyst which spurred settlement and development of natural resources. Aided by branch lines which allowed access to undeveloped regions, settlers quickly took up most available agricultural land by the turn of the century. The exploitation of Alberta's great prairie and mountain coal resources was also intricately tied up with the expansion of railway networks and early settlement in the province's history.

Once the methods of dry land farming and irrigation had been introduced, agricultural production increased at a rapid rate. Advances in new technology and agronomy were displayed in the unique experimental farms, which were often established by the railway companies and situated close to main routes of travel where potential settlers could be influenced. The lumber and clay industries, closely allied with the expansion of settlement, first provided only local and regional demands before becoming important production units with provincial and larger markets.

The oil and gas industry became prominent after World War II, and composed a second period of economic growth for the province. The Pincher Creek area is one of the most significant locales of sour gas resource development in the province.

4.7 PRIORITY AREAS

Priority areas cannot be thoroughly outlined at this level of assessment without complete evaluation information. However, those areas exhibiting definite historic integrity and cohesiveness of theme are worthy for notice as priority areas; for example, the Cardston and district sites, Crowsnest Pass historic groupings, abandoned sites with no present active protection, and historic sites threatened by erosion and vandalism.

4.8 **RECOMMENDATIONS**

The Oldman River Region contains a significant set of historic sites relating to the exploration, settlement, economic growth and development of the region. The sites vary widely in size, condition, and significance. Some merit preservation protection and interpretive development, while others if in conflict with planned development require detailed study to mitigate development impacts. Often historic sites can be preserved in place if their presence is known early in the planning process, and mechanisms can be established on a regional and municipal level. By-laws should be considered which will provide effective zoning and control mechanisms to enhance in place conservation of historic sites which may be adversely affected by proposed development.

It cannot be stressed too highly that this present document be taken as a most preliminary overview inventory only; the assessment level is too low to allow for evaluation as to the overall significance of a particular site in relation to:

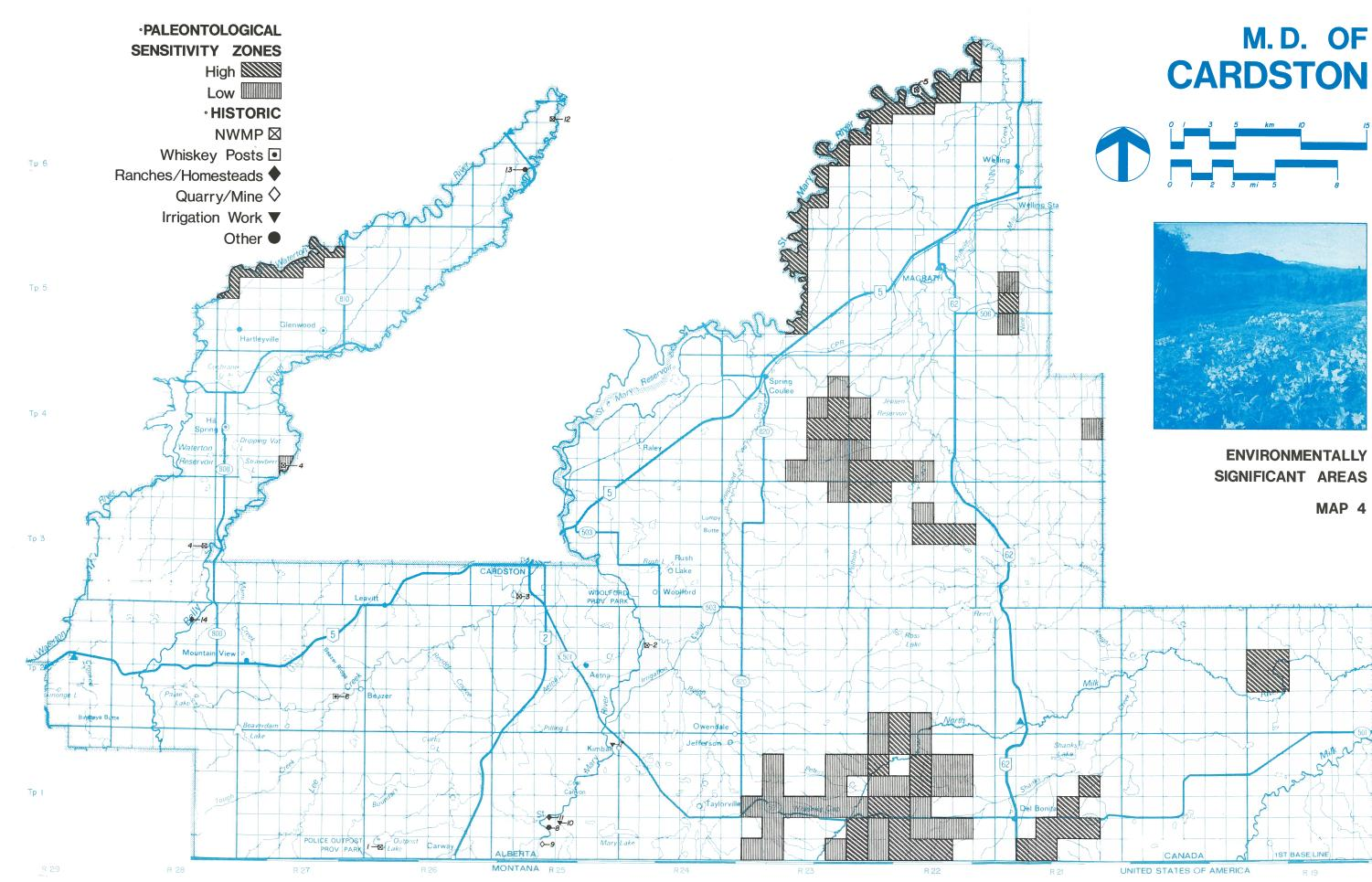
- (1) Regional Criteria
- (2) Provincial Criteria


The inventory has identified some sites; the recommended action would be to continue a follow-up study that incorporates field assessment, structured in accord with the stages of overall regional and municipal planning.

The most notable theme inventory gaps are:

- (1) Early Ranches and Farmsteads
- (2) St. Mary and Other Irrigation Works
- (3) Ethnic and Religious Settlements

Map 4 shows the locations of Historic Sites in the Municipal District of Cardston. A detailed guide to this inventory of Historic Sites is provided in Table 13.






	Чрізкеv Post	tead	tead		- Stopping House	Post		-	ery	ite	Itural	ines	ilns	one Quarry	ard		no	cance	
Registra tion No	a- o- Whiske	Homestead	Farmstead	Ranch	Stoppir	NWMP F	School	Church	Cemetery	Townsite	Agricultura	Coal Mines	Lime Kilns	Sandstone	Brickyard	Oil/Gas	Irrigation	Significance	Reference
1						x	 Poli	 ce L	ake									L	Gardner 1975
2						X	St.	l Mary										Н	Gardner 1975
3						X	Lee	s Cr	eek I									L	Gardner 1975
4						X	Big	Ben I	d I									н	Gardner 1975
5						Х	St.	l Mary I	' / Le	ethbi	ridge I							н	Gardner 1975
. 6	X	Lee	I S															н	Kennedy & Reeves 1984
7												ŀ	l (imb l	all H	ead	work	зX	н	Kennedy & Reeves p.o.
8													Х					М	Kennedy & Reeves p.o.
9												Х						L	Kennedy & Reeves p.o.
10																	Х	L	Kennedy & Reeves p.o.
11		X	Slo	ans I														М	Kennedy & Reeves p.o.
12	X					Х	l Stai	t ndofi I	f / P.	H.R.		a.						Н	Gardner 1975, Kennedy & Reeves 1984
13					X	Pac	l ces I											Н	Kennedy & Reeves p.o.
14				X	Coc	i hrar I	ne Ra I	i anch I	e									М	Tetro 1974

TABLE 13HISTORIC SITES - CARDSTON

27




5.0 CRITERIA FOR REGIONALLY SIGNIFICANT FOSSIL SITES

5.1 Bedrock - Paleontological Remains

5.1.1 Plants and Invertebrates

- 5.1.2 Marine Vertebrates, Dinosaurs, and Mammals
- 5.2 Unconsolidated Sediments-Gravels, etc.



5.0 CRITERIA FOR REGIONALLY SIGNIFICANT FOSSIL SITES

Paleontological resources consist of the remains of past plants and animals. These include the fossil shells and corals (invertebrates) of Paleozoic Age (120,000,000 + years in age) exposed in the limestone formations of the Rocky Mountains; the plants and dinosaurs (vertebrates) of Upper Cretaceous age (80,000,000 years) such as those found in the formations along the Red Deer River; primitive mammals such as those found in the Paskapoo Formations of Paleocene Age (60,000,000 years ago) and the ice age mammals - mammoth, horse, camel, bison of the glacial ages, as recent as 10,000 years ago, found in gravel deposits along river valleys.

Fossil finds vary considerably in their value and significance, depending on their rarity/uniqueness, representativeness, preservation-completeness, and concentration of remains in a locale. Another important consideration is whether they are in "primary context" -- i.e. where the animals originally died and all or most of the skeleton is preserved; or in "secondary context" -moved after death and redeposited in other sediments in another locale.

Map 4 shows the locations of Paleontological Zones of Low, Medium and High Sensitivity in the Municipal District of Cardston.

In general, complete or near complete vertebrate skeletons of any age (except most of those of the last 10,000 years, which are bison), are very rare/unique finds, and considered to be of <u>provincial significance</u>. Scattered elements of particularly rare species, because of their preservation or rare occurrence, are of <u>provincial significance</u>, for example, the Porcupine Hills mammals.

In contrast, scattered broken elements of more common species, for example the Duckbill Dinosaurs of Upper Cretaceous Age or fossil clamshells, could be of <u>local significance</u>; a section, where an invertebrate fossil species was first described, of <u>provincial</u> and possibly <u>international significance</u>, even though the fossil remains are not particularly common at that locale; a good collecting locality for this fossil but not the type section might only be of regional significance.

Significance for paleontological remains can only be established on a site specific basis. The following is a first approximation.

5.1 BEDROCK – PALEONTOLOGICAL REMAINS

Fossils found in the bedrock formations of the Plains, Foothills and Mountains in either primary or secondary contexts.

5.1.1 Plants and Invertebrates

Type sections, major collecting locales - <u>provincial</u> or <u>national</u> <u>significance</u>. Minor collecting locales (others of higher value elsewhere in Province) - regional; scattered remains - local.

5.1.2 Marine Vertebrates, Dinosaurs, and Mammals

		Significance
Primary, deposit skeletal remains - (skelet complete and representative, or rare/new localities and major collecting localities.		Provincial or National
Primary, deposit scattered skeletal remair collecting locales.	is, and minor	Regional
Scattered, isolated and broken secondary elements.	deposited	Local

5.2 UNCONSOLIDATED SEDIMENTS-GRAVELS ETC.

Pleistocene and Holocene Vertebrates

Primary skeletons or parts of rare species - other than bison.

Complete/broken elements of rare/unique species in secondary deposits.

Primary skeletons and parts of common species (Bison).

Partial skeletons and secondary deposited elements of common species (Bison).

Significance

Provincial or National

Provincial or National

Regional or Provincial

Local


6.0 CRITERIA FOR REGIONALLY SIGNIFICANT ARCHAEOLOGICAL SITES

6.1 Environmental Parameters

- 6.1.1 Landform/Location
- 6.1.2 Water Bodies

6.2 Internal Site Parameters

- 6.2.1 Site Contents
- 6.2.2 Site Stratigraphy
- 6.2.3 Site Dating
- 6.2.4 Site Paleoenvironmental Data
- 6.2.5 Site Uniqueness
- 6.2.6 Site Integrity
- 6.2.7 Site Size
- 6.3 Additional Criteria Bison Kills
- 6.4 Additional Criteria Stone Feature Sites



6.0 CRITERIA FOR REGIONALLY SIGNIFICANT ARCHAEOLOGICAL SITES

Two basic criteria were used to establish prehistoric significance in the Oldman River Region: the scientific value of the site and the rareness/uniqueness of the site within the study area.

Scientific values relate to the kind and quality of information (artifacts, butchered bones, and features) a site contains which are of value in understanding prehistoric Native peoples' land use and culture history. In most cases, while a site must be excavated to assess these values, generally one can observe enough from the surface to determine what the potential is. Sites judged to be of scientific significance include relatively small sites, which because of their age are worth studying. As one goes back in time fewer sites are preserved. Consequently, an older site may contain less information than a recent site of the same type -- e.g. a small bison kill, but would be of greater significance because there are so few left.

Small sites also provide information on culture patterns, and while most are of local significance; some, again because of their age, are regionally significant. Some kinds of sites are simply very rare; for example, pictographs and ceremonial sites -- medicine wheels, because very few were ever made or used. They may not contain a great deal of information or be in a good state of repair, but are still significant as a representative of a rare find.

Uniqueness/rarity must also be considered in relationship to the patterns of agricultural land use, which have resulted in massive loss of the most common kinds of site -- tipi rings -- through breaking and plowing of the prairies and terraces. Relatively few of these sites remain today, and those that do are of enhanced value, even though the scientific information they contain, relating to past land use and culture history is extremely variable. Tipi rings represent a single family occupation and are the closest archaeologists can come to excavating a single event.

The following are scientific criteria and weightings, proposed for the study area. These criteria are generally applicable to isolated finds, lithic scatters, campsites, workshops, quarries, bison kills, and some of them to stone feature sites. In a matrix, the sites constitute the rows and the criteria the columns, which are summed by row and squared to increase the value dispersal. Care must be taken to avoid comparing apples and oranges -- i.e. different site types, as each major group must be compared only within itself.

6.1 ENVIRONMENTAL PARAMETERS

6.1.1 Landform/Location

The nature of the landform associated with the site in part reflects the activities at the site.

6.1.1.1 PRAIRIE EDGE - Weighted Value 3

Sites overlooking river/stream valleys, generally within less than 100 m of edge. Often have buried deposits because of cliff top deposition - if less than 100 m + 0.5 bonus point to score.

6.1.1.2 HUMMOCKY MORAINE - Weighted Value 4

Sites in hummocky moraine, depending on their location, may contain deeply stratified deposits. Locational variation is significant -- base of hummock + 0.5 bonus point.

6.1.1.3 HILL TOPS/RIDGE CRESTS - Weighted Value 2

Sites on top of these features often associate with diverse activities - game watching, ceremonial, camp, defense, workshops; stone features may or may not occur. If the site is in a swale or depositional situation + 0.5 bonus.

6.1.1.4 GLACIAL TILL/LAKE PLAINS - FLAT LANDS - Weighted Value 1

Sites associated with uniform landscapes tend to be small isolates, unless a water body is present, although one can get surrounds/kills. May get stratified dune deposits if the site is associated with lacustrine/aeolian deposits + 1 bonus point.

6.1.1.5 STREAM/RIVER VALLEY - Weighted Value 4

The preferred habitat locales for sites. Internal ranking involves stream classes/landforms.

Major River – +3 bonus points Minor River – +2 bonus points Major Stream – +3 bonus points Minor Stream – +2 bonus points Erosional Gulley/Coulee – +1 bonus point

Nested within these categories are a subset of land forms:

(a) Elevated Benchland

Generally glacial - +.1 bonus point.

(b) Elevated Terrace

Generally glacial/gravel fill - +.2 bonus point.

(c) Lower Terrace

Post glacial - +.5 bonus point.

- (i) Gravel fill
- (ii) Silt fill + .1 bonus point
- (d) Slump Block
 - (i) Colluvial fill +.1 bonus point
 - (ii) Erosional – .1 bonus point

6.1.2 Water Bodies

The second environmental variable which is significant is the relationship of the site to present/past water bodies. (One problem is the prediction of past water body locations.) The following categories will be considered.

(a) Lake - Weighted Value 4

Large standing permanent body of potable water, nesting habitat and fish. If site is less than 100 m distant +.5 bonus point.

(b) Kettle/Slough - Weighted Value 3

Small body of water which holds water all year. If less than 100 m distant + .5 bonus point.

(c) Seasonal Slough/Pond - Weighted Value 2

Small water body which generally dries up every year or on a larger cycle - not reliable water source except in certain seasons. If less than 100 m +.5 bonus point.

(d) Spring - Weighted Value 4

Spring located in varying kinds of lands, may be moraines, seeps, etc. If less than 100 m \pm .5 bonus point.

(e) Flowing Water - Permanent - Weighted Value 5

Permanent streams/rivers which flow year round. If less than 100 m + 5 bonus point.

(f) Flowing Water - Intermittent - Weighted Value 1

Small water courses which have water on a seasonal basis only. If less than 100 m + .2 bonus points.

6.2 INTERNAL SITE PARAMETERS

A number of parameters inherent in the site provide the major evaluative criteria to assess significance. Sites exposed in plowed fields may rank higher in this category because of visibility. They must be examined separately from buried sites.

6.2.1 Site Contents

The artifacts and other data contained within the site.

6.2.1.1 SITE CONTENTS - Lithics

The numbers and diversities of chipped stone artifacts within a site.

	weighted values
Stone artifacts present	1
Formed tool present	2
More than one class of tools	3
More than five formed tools	4

Waighted Values

Weighted Values

If exotic or unusual artifacts are found, a bonus of +1 point is added.

6.2.1.2 SITE CONTENT - Faunal Remains

The presence of preserved faunal materials has important implications for scientific interpretive potential.

	weighted values
Faunal materials present	1
Diagnostic (species)	2
Diversity elements	3
Diversity element/species	4

6.2.1.3 SITE CONTENT - Fire Broken Rock

Fire brocken rock is both a chronological and activity type indicator.

	Weighted Values
Present - small amount	1
Present - large amount	2

6.2.1.4 SITE CONTENT - Activity Areas

	Weighted Values	;
Activity areas definable		
Activity/functional areas	2	

Indicates areas can be defined by artifact scatters and differential distributions/associations of tools.

6.2.1.5 SITE CONTENT - Features

	Weighted Values
Hearth/feature present	- 1
More than one type/number (others can	2
be added as required)	

6.2.1.6 SITE CONTENT - Trade/Lithic Procurement

The kinds of lithic materials in the site.

	weighted values
Local microcrystalline only	1
Local cryptocrystalline only	2
Local microcrystalline and cryptocrystalline	2.5
Exotic non-local - one	3
Exotic non-local - 2 or more	4

Weighted Volues

Malaber d Malers

6.2.2 Site Stratigraphy

The resolution of the internal stratigraphy of the site both vertically and horizontally.

6.2.2.1 NUMBER OF OCCUPATIONS

	Weighted Values
Stratified (1/2 one occupation)	1
Vertical/horizontal separation	2

6.2.2.2 CHARACTERISTICS OF THE OCCUPATIONS

	Weighted V	alues
Thin discontinuous	1	
Discontinuous	2	
Continuous - dense	3	

6.2.2.3 STRATIGRAPHIC COMPLEXITY

			weighted val	ues
Simple			. 1	
Moderate			2	
High			3	

6.2.2.4 STRATIGRAPHIC QUALITY

The quality of the stratigraphy to resolve various events/use episodes through time.

	Weighted Values
Undifferentiated	1
Moderate	2
Good	3
Excellent	4

6.2.2.5 DEPTH OF DEPOSITS

The maximum observable depth of the campsite/kill deposits.

	Weighted Values
Greater than 10 cm	1
30 - 50 cm	2
50 cm - 1 m	3
1-2m	4
2-3m	5
3 m +	6

6.2.2.6 USE FREQUENCY

The number of times that different individual events are represented in the site.

	Weighted Values
Low	1
Moderate	2
Intense	3

6.2.2.7 CULTURAL PHASES

Number of different cultural groups represented at the site.

	Weighted Values
One	1
Two three	2, 3, etc.

6.2.3 Site Dating

Presence of materials which will allow chronological/cultural placement of the site.

	Weighted Values
Potential time diagnostic tool types	1
Known time diagnostic tool type	2
Datable obsidian	3
Datable organics	4
Diversity of datable materials	5

6.2.4 Site Paleoenvironmental Data

	Weighted Values	
Presence of geological sediments	1	
Presence of soils	2	
Presence of sediments/soils	3	

6.2.5 Site Uniqueness

The uniqueness or rarity of the site in age or type within the study region in comparison to all other sites.

	Weighted Values
Moderately rare - less than 25%	1
Extremely rare - less than 10%	2
Unique	3

6.2.6 Site Integrity

The integrity/preservation of the site. (NOTE: Need to further factor, plowed versus other land uses).

	Weighted Values
Destroyed - greater than 75%	0
50 - 75%	1
25 - 50%	2
Less than 25%	3
Intact	4

6.2.7 Site Size

The overall size of the site.

	Weighted Values
Less than 10 sq. m	1
10-20 sq. m	2
20 - 50 sq. m	3
50 - 100 sq. m	4
100 - 250 sq. m	5
250 - 500 sq. m	6
500 - 1000 sq. m	7
1000 - 2000 sq m	8
2000 sq. m +	9

6.3 ADDITIONAL CRITERIA - BISON KILLS

In addition to the variables listed earlier which are applicable to kills as well as campsites, lithic scatters and isolated finds, etc. there are certain criteria which are of value for ranking/comparison within a group. The principal of these is the association of the various elements of a bison kill -- kill, campsite and gathering basin.

	Weighted Values
Killonly	1
Kill and camp	2
Kill, camp and gathering basin (plowed)	3
Kill, camp and gathering basin (intact)	6

6.4 ADDITIONAL CRITERIA - STONE FEATURE SITES

Weighted values are generally indicative of the range, and can/should be expanded.

TIPI RINGS	
Number of Rings 1 ring 2 - 3 cluster 4 - 10 cluster 10 - 20 20 - 50 50 - 100 100 +	Weighted Values 1 2 3 4 5 6 7
Definition of Rings	Weighted Values
Poorly defined Variable definition Good definition	0 1 2
Internal Features	Weighted Values
Absent Present	0
CAIRNS	
Size of Cairns	Weighted Values
Small ca. 1 m single tier Moderate ca. 1-2 m stacked Large ca. 2 m + stacked	1 4 10
Number of Cairns	Weighted Values
1 2 - 3 4 - 6 6 +	1 2 3 4
Definition	Weighted Values
Well defined - not vandalized Partially vandalized	2 1
Destroyed	-1

37

.

RARE/UNIQUE STONE FEATURES

	Weighted Values
Medicine wheel	10
Stone circles	10
Effigies	10
Mosaics	10
Drive lanes	10
Stone lines	5
Stone walls	10
Stone arcs	5
Vision quests	10

Rock Art Sites

Portable	Weighted Values
Ribstones	10
Petroglyph boulders	10


Non-Portable - pictograph, petroglyph		Weighted Values	
Single		5	
Multiple		10	


Definition	Weighted Value	es
Faded/vandalized	1	
Good	3	
Excellent	5	

Earth Features

	Weighted Values
Earthmounds	10
Pits	10
Trails	5
Earth lodge	10
Pithouse	10

7.0 CRITERIA FOR REGIONALLY SIGNIFICANT HISTORIC SITES





7.0 CRITERIA FOR REGIONALLY SIGNIFICANT HISTORIC SITES

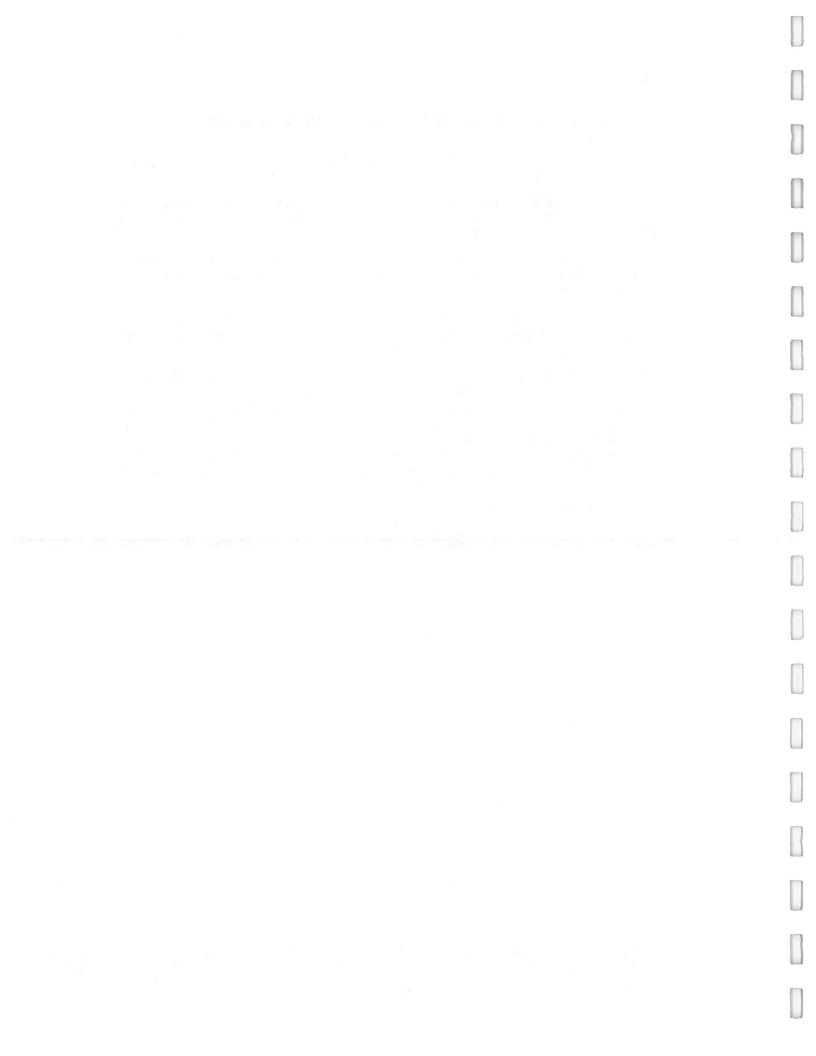
A number of criteria evaluation systems for historic resource significance identification and ranking are now in use across Canada.

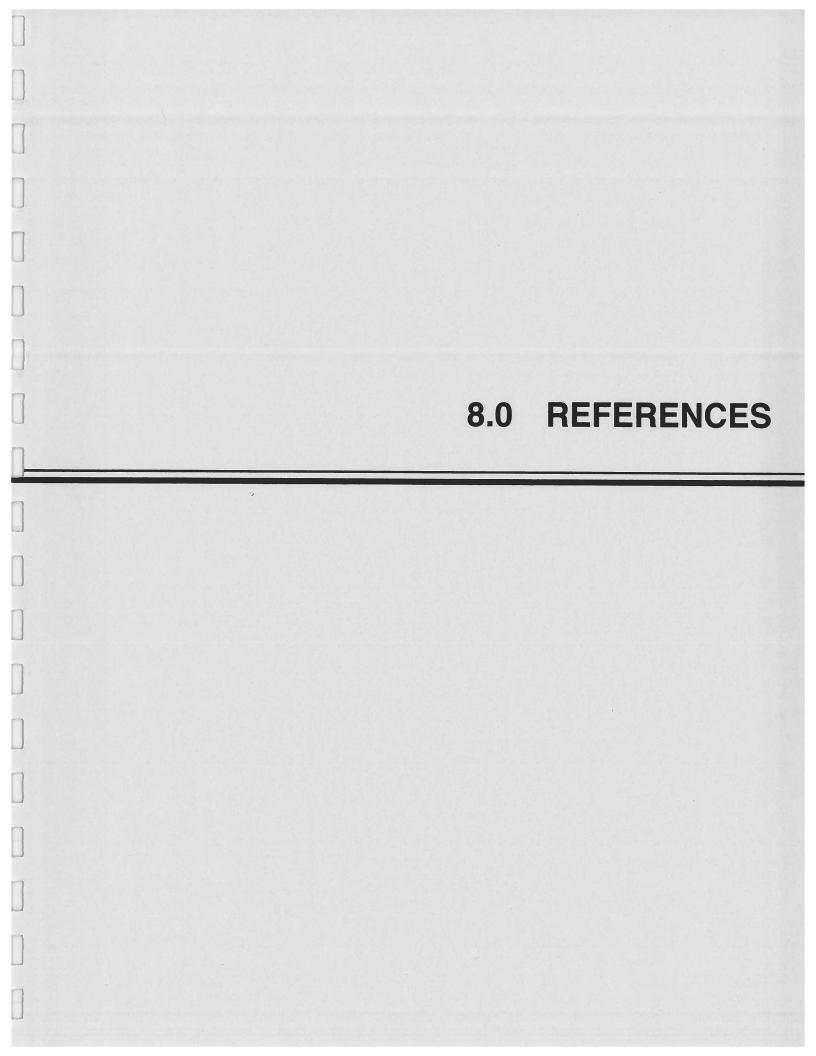
In Alberta, there is a separate format within federal (i.e. Parks Canada) and provincial (Historic Sites Service) levels of government and both Calgary and Edmonton have developed evaluation systems for their own use.


The Historic Sites Service evaluation ranking is aimed at determining a site's qualifications for inclusion as a Provincial or Registered Historic Resource, and is numerically ranked for such purpose. It is, however, heavily weighted towards urban, standing structures.

The City of Calgary's "A Handbook for Evaluating Calgary's Heritage Resources" is a flexible system which was a result of a review of procedures used in cities across North America. It also is heavily weighted towards the urban context.

The proliferation of endless numbers of evaluation systems on a project-per-project basis is not a desirable scenario, and one that should be avoided here if at all possible, if the existing systems took into account the rural or non-standing structure situation. An evaluation checklist has thus been compiled, utilizing information from the City of Calgary, Historic Sites Service and British Columbia Guidelines for Heritage Resource Impact Assessment, and suitably amended to incorporate the rural landscape and appropriate historic themes. A multi-dimensional scaling system is currently being used in evaluating historic period sites in the Oldman River Dam Project area. Designed with the above in mind, it will be generally applicable to the Oldman River Region and should be utilized in developing regional criteria.







8.0 REFERENCES


- Connolly, Catherine E. and Ken Gee, Archaeological Investigations, Rock, Connelly, Cow and Ross Creek Areas, Livingstone Foothills, Crowsnest Pass Area, student report (University of Calgary, Department of Archaeology), on file, Archaeological Survey of Alberta, Edmonton, 1975.
- Gardner, Don, An Inventory and Assessment of Northwest Mounted Police Posts in Southern Alberta, report on file, Albeta Historic Sites Service, Edmonton, 1975.
- Grasspointner, Andy, <u>Archaeology</u> and <u>Ethnohistory</u> of the <u>Milk</u> <u>River</u> in <u>South</u> <u>Alberta</u>, Western Publishers, Calgary, 1980.
- Kennedy, Margaret A. and Brian O.K. Reeves, An Inventory and Historical Description of Whiskey Posts in Southern Alberta, report on file, Alberta Historic Sites Service, Edmonton, 1984.
- Perry, Pamela S., Archaeological Investigations and Interpretations of the St. Mary River Valley, student report (University of Calgary, Department of Archaeology), on file, Archaeological Survey of Alberta, Edmonton, 1974.
- Quigg, J. Michael, The Belly River: Prehistoric Cultural Dynamics in a Northwestern Plains Transitional Zone, <u>National Museum of Man Mercury Series</u>, <u>Archaeological Survey of Canada</u> <u>Paper</u> 23, Ottawa, 1974.
- Reeves, Brian O.K., Crowsnest Pass Archaeological Project 1973 Salvage Excavations and Survey, <u>National Museum of Main Mercury Series</u> <u>Archaeological Survey of Canada Paper</u> 24, Ottawa, 1974.
- Fort Macleod Porcupine Hills Preliminary Preservation Plan, on file, Alberta Historic Sites Service, Edmonton, 1985.
- Ronaghan, Brian M., The Burmis-Lundbreck Corridor Project: Archaeology in the Context of Planning in the Crowsnest Pass, in Archaeology in Alberta, compiled by David Burley, pp. 118-156, <u>Archaeological Survey of Alberta</u> Occasional Paper 25, 1985.

Tatro, Harry A., Survey of Historic Ranches, on file, Parks Canada, 1974.

김 희망 이 동물건 집에 있었다.



9.0 MAJOR ARCHAEOLOGICAL AREA CHECKSHEETS



9.0 MAJOR ARCHAEOLOGICAL AREA CHECKSHEETS

SITE NUMBER:

LOCALITY NAME: Belly River Valley

COUNTY/MUNICIPAL DISTRICT: Cardston

SITE LOCATION:

General: Belly River Valley, from boundary of Waterton Lakes National Park to Glenwood.

Specific: Portions of 33-1-28-4; 2-28-4; 3-28-4; 3-27-4 and 4-27-4.

MAP NO: _____

DESCRIPTION: Variety of terrace campsites, tipi rings and bison kills on the terraces and banks of Belly River.

SIGNIFICANCE: Significant regional focus for settlement.

MANAGEMENT CONSIDERATIONS:

REFERENCES: _____

COMMENTS/RECOMMENDATIONS:

SITE NUMBER:

LOCALITY NAME: St. Mary River Valley

COUNTY/MUNICIPAL DISTRICT: Cardston

SITE LOCATION:

General: Valley, St. Mary River from U.S. Border to St. Mary Reservoir.

Specific: Portions of 1-25; 31-1-24; 2-25; 3-25 and 5-4-25.

MAP NO: _____

DESCRIPTION: Variety of terrace campsites, tipi rings and bison kills on the terraces and banks

T 1642

of St. Mary River.

SIGNIFICANCE: Significant regional focus for prehistoric settlement.

MANAGEMENT CONSIDERATIONS: _____

REFERENCES: _____

COMMENTS/RECOMMENDATIONS: